Review of Russian River Water Quality Objectives

for Protection of Salmonid Species

Listed Under the

Federal Endangered Species Act

August 18, 2000

Prepared under contract to the Sonoma County Water Agency Agreement No. 7-904-110-0 Tasks 5.C.1.a and 5.C.1.b

by

Staff to the Regional Water Quality Control Board North Coast Region 5550 Skylane Boulevard, Suite A Santa Rosa, CA 95403

Robert Klamt, Contract Manager Peter Otis, Project Leader Gail Seymour, Environmental Specialist Fred Blatt, Environmental Specialist

TABLE OF CONTENTS

Background	1
Review Approach Life History Requirements (LHR)	2 3
Comparison to Existing Data	3
Objectives Summary	4
General Life History of the Species	9
Timing of Life History Events	9
Individual pollutant reports	
Dissolved Oxygen	14
Hydrogen Ion Concentration (pH)	23
Temperature	25
Oil and Grease	43
Sediment, Settleable Material, Turbidity, and Suspended Material	49
Aluminum	63
Barium	69
Nutrients	71
Appendix A: Analysis of Russian River Water Quality	
Conditions with Respect to Water Quality	
Objectives for the period 1988 through 1999	81

BACKGROUND

Under the Federal Endangered Species Act of 1973 (ESA), the National Marine Fisheries Service (NMFS) listed steelhead trout (*Oncorhynchus mykiss*) in August, 1997, coho salmon (*Oncorhynchus kisutch*) in October, 1996, and chinook salmon (*Oncorhynchus tshawytsch*) in September, 1999, as threatened species within the Russian River watershed (referred to in this report as the "Species"). The ESA prohibits certain activities that directly or indirectly affect survival of threatened species.

The California Regional Water Quality Control Board, North Coast Region (Regional Water Board) has adopted in its *Water Quality Control Plan for the North Coast Region* (Basin Plan) water quality objectives for the protection of beneficial uses of water. Also contained in the Basin Plan are implementation mechanisms by which the objectives can be met. For the Russian River watershed, a discharger prohibition limiting waste discharges to the period of October 1 through May 14 and at 1% of the receiving water flow, and effluent and receiving water limitations are adopted into waste discharge requirements and federal NPDES permits (Permits) to ensure that water quality objectives are met. As such, the water quality objectives are critical elements of water quality protection.

The Regional Water Board has conducted a review of its existing water quality objectives under contract with the Sonoma County Water Agency (SCWA) for comparison to the water quality requirements of the listed species. This analysis helps determine to what degree the current water quality objectives support the water quality requirements of these species. Where additional protection of the listed anadromous species appears warranted, staff proposes recommendations for amending the Basin Plan to add protection. It is proposed that the additional protection be added to the Basin Plan as a section which specifically addresses listed anadromous species and specifies water quality goals for increased protection. The exact format of the Basin Plan amendment is not known at this point, but conceptually, it will contain new water quality objectives, goals where objectives are not appropriate, and an implementation plan. The implementation plan process will include factors not discussed in this document (such as economics) that may affect the numeric objectives themselves or the manner in which they are expressed and the actions expected to attain them. Numerous comments were received in a previous draft of this report that pertain to implementation. Those documents and suggestions will be incorporated into the Basin Plan amendment process.

As part of the process of modifying water quality objectives, the Regional Water Quality Control Board will consider factors specified in Water Code Section 13241 and propose a program of implementation or mechanisms for achieving the objectives consistent with Section 13242. This may lead to adjustment of the objectives and/or goals recommended herein. For example, if a goal or objective is found not to be reasonably achievable due to natural or other uncontrollable factors, implementation mechanisms would reflect that. Explanation of those factors and resulting proposed implementation will be discussed in the documents proposing a Basin Plan amendment. Those documents also will address questions of geographic specificity.

This report outlines the approach taken for review of the water quality objectives, some comparison of existing and proposed objectives to existing water quality data, and proposed recommendations. Individual reviews of the pollutants/characteristics and attendant water quality objectives are presented as separate chapters within this report.

A January, 2000 draft was reviewed by other agencies with jurisdiction and interest in the Species:

- NCRWQCB management clarity, adequacy and approach
- State Water Board legal, water rights and water quality staff approach and consistency with statewide policy and standards
- USEPA staff approach and consistency with federal Clean Water Act provisions

- National Marine Fisheries Service adequacy in protecting Species under FESA
- California Department of Fish and Game adequacy in protecting Species
- Sonoma County Water Agency approach, adequacy in protecting the Species, and regulatory implications

REVIEW APPROACH

We reviewed eight pollutants/chemicals or water quality characteristics:

Dissolved Oxygen Sediment, (settleable material, sediment deposition,

Hydrogen Ion (pH) turbidity, suspended sediment)

pH Aluminum
Temperature Barium
Oil and Grease Nutrients

The review included three narrative objectives and five numeric objectives. Our thrust was to determine if a current objective was protective of aquatic life, especially the Species, and if not, what might be a more reasonable objective. For each pollutant/characteristic, we performed literature reviews, relying heavily on USEPA "criteria documents" where available and current. Other scientific literature supplemented that information, and for some pollutants/characteristics formed the majority of the basis for a proposed change to the water quality objective.

We then assessed implementation of the objective through the permit process and compliance with the objective under the existing regulatory framework. That work is still in progress and is reported on only partially in this report for specific objectives. While we believe the concept of including objectives in permits as effluent and receiving water limitations is sound, we recognize implementation must be evaluated. The Basin Plan amendment process will more fully address implementation mechanisms.

As a logical extension of the literature review and compliance assessment, proposed recommendations suggest three basic alternatives or combinations:

- 1. No change the water quality objective and its implementation are adequate
- 2. Change the objective the water quality objective is not adequate to ensure "no take" and a recommendation for a revised objective or target is proposed
- 3. Change the regulatory framework though the objective is adequate, the implementation is not, and a recommendation for modifying the framework is proposed

Notable exceptions to the above approach are for toxicity and the "priority pollutants" that were promulgated by USEPA in the California Toxics Rule. Clean Water Act provisions require the State to include the criteria adopted in the CTR within Permits. Our review would have been redundant, and implementation within Permits is required. A Basin Plan amendent will need to be adopted to align it with the CTR. Of these metals, for example, cadmium, copper, mercury and selenium pose particular problems for salmonids and will need to be regulated at stricter levels than those currently in place. As the result of formal ESA Section 7 consultation with NMFS on the CTR, within four years ambient water quality criteria for mercury, selenium and cadmium will be developed that are expected to be more protective of salmonids. However, NMFS believes the alternative criteria proposed in the biological opinion are the minimum needed to adequately protect listed salmonids and recommends that they should be immediately incorporated into the Russian River water quality objectives. Another exception was for color, tastes and odors, floating material, bacteria, and radioactivity.

Life History Requirements (LHR)

Staff conducted extensive literature reviews and interviews to research the water quality life history requirements of the Species in the Russian River system. Staff investigated the most pertinent requirements, including: temperature, dissolved oxygen, pH, sediment, suspended material, settleable material, turbidity, toxicity, pesticides, and chemical constituents. When possible, requirements were summarized by four life stages, specifically: adult migration, embryo incubation/fry emergence (hatching), freshwater rearing, and seaward migration. After determining the LHR of the Species, staff compared those requirements to the existing water quality objectives listed in the Basin Plan. Where the objectives appeared to support the survival of the Species, no changes were recommended. Where it appeared objectives needed refinement to provide protection of the Species (i.e., realigned with the LHR), staff provided recommendations for amending objectives. Beneficial use designations were also reviewed and recommendations presented where warranted.

Comparison to Existing Data

This element of the project has reached an interim milestone, and will be expanded with new data and to some extent through scenario analysis with a refined Russian River water quality model. Current data are sparse for tributaries for most of the pollutants/characteristics reviewed, with the exception of temperature. Mainstem water quality data go back into the early 1970s, but more recent information is sparse as well. Stepped-up data collection efforts in the future will fill some of the data gaps and provide for a more thorough analysis in the Basin Plan amendment process.

At this point, the analysis is cursory and primarily for the key mainstem Russian River stations, except for temperature which includes tributaries. We have recently organized a Russian River interagency temperature monitoring workgroup which will facilitate collaboration in the collection and sharing of temperature data in the tributaries of the Russian River watershed. It is the objective of the Board to continue to collect data and synthesize data collected by the Board and others to provide a more accurate picture of the site-specific effects of various activities in the Russian River watershed, their affect on water quality, and the corresponding affect on protected salmonid populations. The interim report is appended to this report. Summary statements of implementing mechanisms are provided for each pollutant/characteristic in the individual chapters of this report.

OBJECTIVES SUMMARY

Water quality standards are comprised of the designated beneficial uses of water and water quality objectives to protect those beneficial uses along with an antidegradation statement. The Basin Plan identifies and describes the beneficial uses of water for the Russian River. Those of most concern for protecting the Species are summarized in Table 1.

Table 1. Summary of Beneficial Water Uses of Concern for the Russian River

Beneficial Water Use	Description
Cold Freshwater Habitat (COLD)	Use of water that supports water ecosystems including, but not limited to, preservation or enhancement of aquatic habitat, vegetation, fish, or wildlife, including invertebrates.
Migration of Aquatic Organisms (MIGR)	Uses of water that support habitat necessary for migration or other temporary activities by aquatic organisms, such as anadromous fish.
Spawning, Reproduction, and/or Early Development (SPAWN)	Uses of water that support high quality aquatic habitats suitable for reproduction and early development of fish.
Estuarine Habitat (EST)	Uses of water that support estuarine ecosystems including, but not limited to, preservation or enhancement of estuarine habitat, vegetation, fish, shellfish, or wildlife (e.g., estuarine mammals, waterfowl, shorebirds).
Rare, Threatened, or Endangered Species (RARE) *	Uses of water that support habitats necessary, at least in part, for the survival and successful maintenance of plant or animal species established under state or federal law as rare, threatened or endangered.

^{*} The Russian River is currently not designated RARE, but it is staff's recommendation to add this designation.

The Basin Plan also lists the water quality objectives that apply to the Russian River. The objectives are narrative and numeric values, summarized in Table 2a along with any discharge prohibitions applicable to the Russian River.

Table 2a. Summary of existing Water Quality Objectives and Prohibitions for the Russian River

Water Quality Objective	Description
	NARRATIVE OBJECTIVES
Color	Waters shall be free of coloration that causes nuisance or adversely affects beneficial uses.
Taste and Odors	Water shall not contain taste- or odor-producing substances in concentrations that impart undesirable tastes or odors to fish flesh or other edible products of aquatic origin, or that cause nuisance or adversely affect beneficial uses.
Floating Material	Waters shall not contain floating material, including solids, liquids, foams, and scum, in concentrations that causes nuisance or adversely affects beneficial uses.
Suspended Material	Waters shall not contain suspended material in concentrations that causes nuisance or adversely affects beneficial uses.
Settleable Material	Waters shall not contain substances that result in deposition of material that causes nuisance or adversely affects beneficial uses.
Oil and Grease	Water shall not contain oils, greases, waxes, or other materials in concentrations that result in a visible film or coating on the surface of

Water Quality Objective	Description								
	the water or on objects in the water, that cause nuisance, or that								
	otherwise adversely affect beneficial uses.								
Biostimulatory Substance	Water shall not contain biostimulatory substances in concentrations								
	that promote aquatic growths to the extent that such growth causes								
	nuisance or adversely affect beneficial uses.								
Sediment	The suspended sediment load and suspended sediment discharge rate								
	of surface water shall not be altered in such a manner as to causes a								
	nuisance or adversely affect beneficial uses.								
Temperature	The natural receiving water temperature of intrastate waters shall not								
	be altered unless it can be demonstrated to the satisfaction of the								
	Regional Water Board that such alteration in temperature does not								
	adversely affect beneficial uses. At no time or place shall the								
	temperature of COLD water be increased by more than 5°F above								
	natural receiving water temperature.								
Toxicity	All waters shall be maintained free of toxic substances in								
	concentrations that are toxic to, or that produce detrimental								
	physiological responses in human, plant, animal, or aquatic life.								
Pesticides	No individual pesticide or combination of pesticides shall be present in								
	concentrations that adversely affect beneficial uses. There shall be no								
	bioaccumulation of pesticide concentrations found in bottom sediments								
	or aquatic life.								
Chemical Constituents	Waters designated for use as domestic or municipal supply (MUN)								
	shall not contain concentrations of chemical constituents in excess of								
	the limits specified in California Code of Regulations, Title 22,								
	Chapter 15, Division 4, Article 4, Section 64435 and Section 64444.5.								
	NUMERIC OBJECTIVES								
Turbidity	Turbidity shall not be increased more than 20 percent above naturally occurring background levels.								
Dissolved Overson	<u> </u>								
Dissolved Oxygen	Dissolved oxygen concentrations shall not conform to those limits								
	listed in Table 3-1 of the Basin Plan (Water Quality Objectives). For waters not listed in Table 3-1, and where dissolved oxygen objectives								
	are not prescribed, the dissolved oxygen concentrations shall not be								
	reduced below the following minimum levels at any time.								
	reduced below the following minimum levels at any time.								
	Waters designated WARM, MAR, or SAL 5.0 mg/L								
	Waters designated COLD								
	Waters designated SPWN								
	Waters designated SPWN during critical								
	Spawning and egg incubation periods9.0 mg/L								
	Spanning and ogg measures periods my 2								
	At a minimum, waters will contain 7.0 mg/L at all times. Ninety								
	percent of the samples collected in any year must contain at least 7.5								
	mg/L. Fifty percent of the monthly means in any calendar year shall								
	contain at least 10.0 mg/L.								
pН	The pH shall conform to those limits listed in Table 3-1 of the Basin								
	Plan (Water Quality Objectives). For waters not listed in Table 3-1,								
	and where pH objectives are not prescribed, the pH shall not be								
	depressed below 6.5 nor raised above 8.5.								
	Changes in normal ambient pH levels shall not exceed 0.2 units in								
	waters with designated marine (MAR) or saline (SAL) beneficial uses								
	nor 0.5 units within the range specified above in fresh waters with								
	<u>-</u> -								

Water Quality Objective	Description							
	designated COLD or WARM beneficial uses.							
	The pH of waters will always fall within the range of 6.5 to 8.5.							
2,4-D PGBE ester	No sample shall exceed 40 parts per billion acid equivalent. No series of samples averaged over a 24-hour period shall exceed 2 parts per billion acid equivalent.							
	PROHIBITIONS							

The discharge of soil, silt, bark, slash, sawdust, or other organic and earthen material from any logging, construction, or associated activity of whatever nature into any stream or watercourse in the basin in quantities deleterious to fish, wildlife, or other beneficial uses is prohibited.

The placing or disposal of soil, silt, bark, slash, sawdust, or other organic and earthen material from any logging, construction, or associated activity of whatever nature at locations where such material could pass into any stream or watercourse in the basin in quantities deleterious to fish, wildlife, or other beneficial uses is prohibited.

There shall be no discharge of 2,4,5-T or 2,4,5-TP to waters of the State within the North Coast Region.

- "...point source waste discharges... are prohibited in the following locations in the Region:
- ... 4. The Russian River and its tributaries during the period of May 15 through September 30 and during all other periods when the waste discharge flow is greater than one percent of the receiving stream's flow as set forth in NPDES permits. ..."

Table 2b is a comparison of Basin Plan objectives to recent USEPA criteria.

Table 2b. Basin Plan water quality objectives versus USEPA criteria summary.

	USEPA NTR ¹	USEPA CTR	USEPA National	REGION I	
Chemical	Current	Proposed ² (8/5/97)	Recommended	Basin Plan	
or	Criteria	(ng/ L)	³ (12/10/98)	4	
Pollutant	(ng/L)		(ng /L)	(ng/L)	COMMENTS
Aluminum	N/A	N/A	750 CMC ⁵	1,000	In pH 6.5-9.0; expressed as total recoverable metal and in water
		Non-priority	87 CCC		w/hardness of 100 mg/L as CaCO3; EPA non-priority pollutant
Arsenic	360 CMC	340 CMC	340 CMC	50	Expressed as dissolved metal and as total arsenic
	190 CCC	150CCC	150 CCC		
Barium	None	N/A	N/A	1,000	Experimental data=insoluble barium concentration in freshwater would
		Non-priority			have to exceed 50K µg/L before toxicity to aquatic life would occur.
					EPA non-priority pollutant
Cadmium	3.7 CMC	4.3 CMC	4.3 CMC	10	Expressed as dissolved metal; in hardness of 100 mg/L as CaCO3
	1.0 CCC	2.2 CCC	2.2 CCC		
Chromium	N/A	570 CMC	570 CMC	50	Expressed as dissolved metal; in hardness of 100 mg/L as CaCO3;
(III)		74 CCC	74 CCC		Not specific to valence state
Chromium	15 CMC	16 CMC	16 CMC		Expressed as dissolved metal; in hardness of 100 mg/L as CaCO3
(VI)	10 CCC	11 CCC	11 CCC		Not specific to valence state
Copper	17 CMC	13 CMC	13 CMC	Not listed	Expressed as dissolved metal; in hardness of 100 mg/L as CaCO3
11	11 CCC	9 CCC	9 CCC		
Lead	e(1.273[ln(hard	N/A	65 CMC	50	Expressed as dissolved metal; in hardness of 100 mg/L as CaCO3;
	ness)]-4.705)		2.5 CCC		EPA currently working on Nat'l recommended criteria. Expected to
	CMC				change significantly
	e(1.273[ln(hard				
	ness)]-1.460)				
	CCC				
3.4	2.4 CMC	1.4 CMC	1.4 CMC	2	Eumoscad as disselved mately mathylar-array
Mercury	0.012 CCC	1.4 CMC 0.77 CCC	0.77 CCC	2	Expressed as dissolved metal; methylmercury
Colonis	260 CMC	CMC N/A	CMC N/A	10	EPA is recalculating CMC based on "additive" selenium. The CCC is
Selenium	35 CCC	5 CCC	5 CCC	10	expressed as total recoverable metal and in hardness of 100 mg/L as
	33 CCC	3 000	3 000		CaCO3
Silver	e(1.72[ln(hardn	CMC N/A	3.4 CMC	50	Expressed as dissolved metal; in hardness of 100 mg/L as CaCO3
	ess)]-6.52)	CCC N/A	CCC N/A		EPA has not determined National recommended CCC criteria for silver
Sediment	N/A	N/A	N/A	Amounts	Narrative objectives prohibiting deposition, nuisance, or adverse effect
				deleterious	on beneficial uses

Chemical or Pollutant	USEPA NTR ¹ Current Criteria	USEPA CTR Proposed ² (8/5/97) (ng/L)	USEPA National Recommended ³ (12/10/98)	REGION I Basin Plan	COMMENTS
	(ng/L)	NT/A	(ng /L)	(ng/L)	COMMENTS
Turbidity	N/A	N/A	N/A	<20% increase	Increase compared to "natural backgournd levels"
Temperature	N/A	N/A	N/A	<5° increase	Increase compared to "natural receiving water temperature" and not to increase unless it "does not adversely affect beneficial uses."
Nutrients	N/A	N/A	N/A	No toxicity and no biostimulatio n	Narrative objectives prohibit toxicity to aquatic life and promotion of aquatic growths that "cause nuisance or adversely affect beneficial uses.
Oil and grease	N/A	N/A	N/A	Amounts deleterious	Narrative objective that prohibits visible film or coating "that cause nuisance, or that otherwise adversely affect beneficial uses.
рH	N/A	N/A	N/A	6.5 – 8.5	Minimum of 6.5 units and maximum of 8.5 units; no discharge shall change pH more than 0.5 units within that range

¹ U. S. Environmental Protection Agency. 1986. Quality Criteria for Water 1986. Office of Water, EPA 440/5-86-001.

² U. S. Environmental Protection Agency. 1997. Water Quality Standards: Establishment of Numeric Criteria for Priority Toxic Pollutants for the State of California; Proposed Rule. Federal Register, Vol. 62, No. 150: August 5, 1997.

³ U. S. Environmental Protection Agency. 1998. National Recommended Water Quality Criteria; Notice; Republication. Federal Register, Vol. 63, No. 237: December 10, 1998.

⁴ For chemical constituents, the objectives are for beneficial use MUN, domestic and municipal drinking water supply. For other beneficial uses, the narrative objective prohibits toxic chemicals in toxic amounts. For other beneficial uses, the objectives are narrative. NCRWQCB. 1994. Water Quality Control Plan for the North Coast Region. North Coast Regional Water Quality Control Board, Santa Rosa, CA CCC = Continuous Criteria Concentration; CMC = Continuous Maximum Concentration

General Life History of the Species

The life cycles of anadromous salmonids are complex and remarkable. While each of the three Species have slightly different strategies, timing, and spatial distributions within a river system, they all follow the same general pattern. After maturing in the ocean for anywhere from 1-4 years, the fish begin entering the Russian River system in fall for spawning. As flow and water quality conditions allow, fish migrate to their natal spawning grounds and build nests or redds in the river gravel for spawning. After spawning, chinook and coho salmon die while steelhead are capable of migrating back to the ocean and returning another year to spawn again. After 1-3 months of incubation in the gravel, fry hatch, emerge, and seek the safety of protected, slow moving water as they feed and avoid predation. The young coho and steelhead rear in fresh water for 1-4 years before migrating back to the ocean to start the cycle over again. Young chinook on the other hand rear in freshwater for several months before returning to the ocean.

Timing of Life History Events for Species in the Russian River

The timing of life history events for the Species in the Russian River are summarized in Tables 3a, b, and c. It should be noted that the timing of the events presented in those tables is somewhat general in nature as environmental conditions ultimately determine when a species will begin, conduct, and complete life cycle events. The three tables present three different timing scenarios of life history stages (LHS) for Russian River coho salmon, steelhead trout and chinook salmon. Our review of and proposal for objectives was based on Table 3a, which was derived from a number of sources and discussions with local professionals, agency and private. Upon receiving comments from reviewers of this draft, we have concluded that further analysis is required to determine which of these tables, or possibly a combination of, most accurately reflects the timing of the Species. That analysis will be presented in the Basin Plan amendment documents.

Coho Salmon

Adult coho can enter the Russian River as early as mid-October with migration lasting through mid-February. The migration peak usually occurs in mid-November through mid-January. Spawning can occur anytime after fish have reached natal spawning grounds and environmental conditions permit, but generally occurs December through February. Coho salmon remain in the stream and die after spawning. The initiation of embryo incubation coincides with spawning and lasts through mid-April. Young coho rear in freshwater for one to two years before migrating back to sea to begin the process again. The seaward migration of juveniles begins in February and extends through mid-June, with the peak occurring in April.

Steelhead Trout

Adult steelhead begin migrating into the Russian River in mid-November and can continue through mid-May with the peak typically occurring in mid-December through mid-March. Spawning can occur anytime after fish have reached natal spawning grounds and environmental conditions permit but typically occurs January through March. As a repeat spawner, adult steelhead begin migrating back the sea after spawning. Incubation of embryos coincides with spawning and can last through mid-June. Young steelhead rear in freshwater for at least one year and up to four years before migrating back to sea to begin the process again. The seaward migration of juveniles begins in January and extends through mid-June, with the peak occurring in April.

Chinook Salmon

Adult chinook migrate the earliest of Russian River anadromous salmonids. They can begin entering the river as early as mid-September, as environmental conditions allow, with migration lasting through mid-December. The migration peak typically occurs in October. Spawning can occur anytime after fish have reached natal spawning grounds and environmental conditions permit.

This is typically occurs October through January. As with coho salmon, chinook salmon remain in the stream and die after spawning. Incubation of embryos coincides with spawning but persists through March. Young chinook rear in freshwater for several months, usually February through mid-June, and then migrate back to the ocean. They may spend a significant portion of time in the estuary.

INDIVIDUAL POLLUTANT REPORTS

The reviews of water quality objectives follow as individual chapters to this report.

References Cited

- Jones and Stokes Associates, Inc. 1985. Fisheries study of the increased use of the existing Russian River projects alternative for the Sonoma County Water Agency Water Supply and Transmission System Project, Figure 2-2.
- Steiner Environmental Consulting, 1996. A history of the salmonid decline in the Russian River, Potter Valley, California, 12 + 71 pgs.
- Trinity and Associates, Inc. 1994. Status of steelhead populations in California in regards to the Endangered Species Act: background report prepared for the Association of Water Agencies Russian River. Arcata, CA, 3 + 99 pgs.
- U. S. Environmental Protection Agency. 1986. Quality criteria for water 1986. Office of Water, EPA 440/5-86-001.
- U. S. Environmental Protection Agency. 1997. Water quality standards: establishment of numeric criteria for priority toxic pollutants for the State of California, proposed rule. Federal Register, Vol. 62, No. 150: August 5, 1997.
- U. S. Environmental Protection Agency. 1998. National recommended water quality criteria; notice; republication. Federal Register, Vol. 63, No. 237: December 10, 1998.
- North Coast Regional Water Quality Control Board. 1996. Water quality Control Plan for the North Coast Region. Santa Rosa, CA

Table 3a Timing of life history stages for Russian River coho salmon, steelhead trout, and chinook salmon. Multiple sources were used for this table, including agency and private professionals.

Coho	Oct	Nov	Dec	Jan	Feb	Mar	Apr	May	June	July	Aug	Sept
adult river entry												
spawning												
embryo incubation												
Freshwater rearing												
seaward outmigration												

Steelhead	Oct	Nov	Dec	Jan	Feb	Mar	Apr	May	June	July	Aug	Sept
Adult river entry												
spawning												
embryo incubation												
Freshwater rearing												
seaward outmigration												

Chinook	Oct	Nov	Dec	Jan	Feb	Mar	Apr	May	June	July	Aug	Sept
Adult river entry	. []											
spawning												
embryo incubation												
Freshwater rearing												
seaward outmigration												

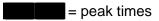


Table 3b
Timing of life history stages in the Russian River for chinook, coho, and steelhead (from Trinity Associates Inc. 1994; Steiner Environmental Consulting, 1996)

Coho	Oct	Nov	Dec	Jan	Feb	Mar	Apr	May	June	July	Aug	Sept
Upstream migration												
Spawning												
Incubation												
Emergence												
Juvenile Rearing												
Smolt immigration												

Chinook	Oct	Nov	Dec	Jan	Feb	Mar	Apr	May	June	July	Aug	Sept
Upstream migration												
Spawning												
Incubation												
Emergence												
Juvenile Rearing												
Smolt immigration												

Steelhead	Oct	Nov	Dec	Jan	Feb	Mar	Apr	May	June	July	Aug	Sept
Upstream migration												
Spawning												
Incubation												
Emergence												
Juvenile Rearing												
Smolt immigration												

Table 3c Seasonal Pattern of Life History Events of Major Anadromous Fish Species in the Russian River (from Jones and Stokes Associates, Inc. 1985)

Coho	Oct	Nov	Dec	Jan	Feb	Mar	Apr	May	June	July	Aug	Sept
Upstream migration												
Spawning												
Downstream migration												

Steelhead	Oct	Nov	Dec	Jan	Feb	Mar	Apr	May	June	July	Aug	Sept
Upstream migration												
Spawning												
Downstream migration										Adults		
Downstream migration										Young		

Chinook	Oct	Nov	Dec	Jan	Feb	Mar	Apr	May	June	July	Aug	Sept
Upstream migration												
Spawning												
Downstream migration												

DISSOLVED OXYGEN

Background

Adequate concentrations of dissolved oxygen (DO) are critical for the survival of fish, invertebrates, and other aquatic life. Salmonids are very sensitive to reduced DO concentrations. Reduced levels of DO impact growth and development of different life stages of salmon, including eggs, alevins, and fry, as well as the swimming, feeding, and reproductive ability of juveniles and adults. Such impacts can affect fitness and survival by altering embryo incubation periods and thus the timing of life cycles, decreasing the size of fry, increasing the likelihood of predation, and decreasing feeding ability. While most natural waters have adequate DO levels for the normal function of aquatic life, impacts from large amounts of organic debris, nutrients from sewage or agricultural runoff, sedimentation of spawning redds, and elevated temperature can reduce DO concentrations or the availability of DO.

The different life stages of salmonids vary in their sensitivity to changes in DO and the levels required for survival. Migrating adults need adequate levels of DO to sustain upstream swimming. Embryos and alevins need high levels of DO to develop and survive, and juveniles need adequate DO to grow, feed, avoid predation, and survive to successfully reach the ocean.

Life History Requirements (LHR)

Literature reviews were conducted to determine dissolved oxygen requirements for steelhead trout (*Oncorhynchus mykiss*), coho salmon (*Oncorhynchus kisutch*), and chinook salmon (*Oncorhynchus tshawytscha*). When possible, requirements are summarized by four life stages of the species: upstream migrating adults, spawn/incubation, freshwater rearing, and seaward migration. In general, there were some references specific to the DO requirements of the individual Species but most of the information covered salmonids as a general group of fish. Therefore, the following information applies to salmonids in general, with specific species references as appropriate.

Adult Migration - mid-October to mid-May for three Species combined

The upstream migration by adult salmonids is typically a stressful endeavor. Sustained swimming over long distances requires high expenditures of energy and therefore requires adequate levels of dissolved oxygen. Davis et al. (1963) reported that maximum sustainable swimming speeds of juvenile and adult coho salmon were reduced when DO dropped below saturation at temperatures between 50-68 °F. Further, swimming performance dropped sharply when DO was decreased to 6.5-7.0 mg/L at all temperatures studied. Migrating adults exhibited an avoidance response when DO was below 4.5 mg/L and resumed migration when DO was at 5.0 mg/L (Hallock et al. 1970). McMahon (1983) recommends DO levels > 6.3 mg/L for successful upstream migration of anadromous salmonids.

EPA (1986) presents the following table for salmonid life stages other than embryonic and larval:

	Water Column
Level of effect	mg/L
No Production Impairment	8
Slight Production Impairment	6
Moderate Production Impairment	5
Severe Production Impairment	4
Limit to Avoid Acute Mortality	3

Summary: For migrating adult salmonids, surface water DO should not be depressed below

7.0 mg/L or 80% saturation, whichever is greater. A DO level of 7.0 mg/L builds

in some margin of safety for migrating fish.

Embryo Incubation and Fry Emergence – December to mid-June for all three Species combined While spawning is closely tied to incubation in time, the requirements for each are different. Spawning requirements apply to adults while incubation refers to the eggs. The water quality requirements for spawning salmonids mimic those discussed above for migration, and as such, the following information addresses the DO requirements for incubating embryos and early larval stages.

Embryonic and larval stages are especially susceptible to low DO levels as their ability to extract oxygen is not fully developed and their relative immobility prevents them from migrating to more favorable conditions. The DO requirements for successful incubation of embryos and emergence of fry is tied to intragravel DO levels. Intragravel DO is typically a function of many chemical, physical, and hydrological variables, including: the DO of the overlying stream water, temperature, substrate size and porosity, biochemical oxygen demand of the intragravel water and substrate, the gradient and velocity of the stream, channel configuration, depth of water, etc.

Embryos can survive when DO is below saturation (and above a critical level), but development typically deviates from normal. Embryos were found to be smaller than normal and hatching either delayed or premature when DO was below saturation throughout development (Doudoroff and Warren 1965). Silver et al. (1963) found newly hatched steelhead and chinook alevins were smaller and weaker when embryos were incubated at low or intermediate DO levels as compared to embryos incubated at high DO levels. Reduced DO levels lengthened the incubation period of coho embryos and also produced smaller alevins than normal (Shumway et al. 1964). Field studies have shown that survival of steelhead (Cobel 1961) and coho embryos (Phillips and Campbell 1961) is correlated to intragravel DO. Phillips and Campbell (1961) concluded that intragravel DO must average 8 mg/L for embryos and alevins to survive well. Embryo survival drops significantly at \leq 6.5 mg/L and concentrations < 3.0 mg/L are lethal (Coble 1961; Shumway et al. 1964; Davis 1975). For successful reproduction of anadromous species, Bjornn and Reiser (1991) recommend DO near saturation and temporary reductions should not drop below 5.0 mg/L. McMahon (1983) recommends DO levels be \geq 8.0 mg/L for high survival and emergence of fry.

EPA (1986) presents the following table for salmonid embryo and larval stages:

7 7 0 00	Water Column	Intragravel
Level of effect	mg/L	mg/L
No Production Impairment	11	8
Slight Production Impairment	9	6
Moderate Production Impairment	8	5
Severe Production Impairment	7	4
Limit to Avoid Acute Mortality	6	3

The EPA assumption of a 3 mg/L loss in DO from the surface waters to the intragravel is a minimum and highly sedimented gravels may experience DO losses of more than 6 mg/L. In an alluvial system like the Russian River, there is a high degree of connection between the water column and intragravel flow that is important to incubating embryos. Depressed levels of intragravel DO are more likely in a system where that connection is not as complete or in areas with heavy sedimentation, however, the 3 mg/L or greater difference between the water column and the intragravel water will be assumed until site specific data are collected to demonstrate higher intragravel levels. EPA (1986) further reports that for embryonic, larval and early life stages, any averaging period that might be used should not exceed 7 days. This short time is needed to

adequately protect these sensitive life stages. If any averaging period is used it should be a moving average rather than a calendar-week or calendar-month average.

Summary: Surface water DO should not be depressed below 11.0 mg/L in order to maintain an

intragravel DO level of 8.0 mg/L during incubation and early larval stages (December to mid-June). If the natural surface water temperature makes 11.0 mg/L prohibitive, DO should not be depressed below 100 percent saturation.

Freshwater Rearing – Continuously for all 12 months of the year for all three Species combined Salmonids are strong active swimmers requiring highly oxygenated waters (Spence 1996) and this is true during the rearing period when feeding, growing, and avoiding predation are dominant. DO must be above a critical level for rearing salmonids to survive and occupy streams. A typically critical period for low DO conditions, especially in small streams, is during the summer when flows are low and temperatures are elevated. As water temperatures increase the amount of oxygen that can dissolve in the water decreases. Any large amounts of organic debris, which require oxygen for breakdown, can be especially detrimental during this period. Also detrimental can be the release of hypolimnetic water from deep, productive reservoirs that have marginally low oxygen levels.

Davis (1975) reported no impairment to rearing salmonids if the DO averaged 8.0 mg/L, with deprivation beginning at 6.0 mg/L. Davis (1963) and Dahlberg et al. (1968) found that the maximum swimming speed of coho and chinook decreased when DO dropped below saturation (8-9 mg/L at 68 °F), and below 6.0 mg/L swimming speed was significantly reduced. Growth rate and food conversion efficiency of coho fry is optimum at DO above 5.0 mg/L (McMahon 1983) with growth and food conversion decreasing rapidly when DO drops to below 4.5 mg/L (Herrmann et al. 1962; Brett and Blackburn 1981).

EPA (1986) presents the following table for salmonid life stages other than embryonic and larval:

	Water Column
Level of effect	mg/L
No Production Impairment	8
Slight Production Impairment	6
Moderate Production Impairment	5
Severe Production Impairment	4
Limit to Avoid Acute Mortality	3

Summary:

For salmonid rearing, surface water DO should not be depressed below 7.0 mg/L or 80% saturation, whichever is greater. A DO level of 7.0 mg/L builds in some margin of safety for rearing juveniles.

Seaward Migration – January to mid-June for all three Species combined

Smoltification is a physiologically demanding period for salmonids, making this stage particularly sensitive to environmental stress factors (McMahon 1983). There is little information specific to DO requirement for salmonids' seaward migration, however this stressful event probably requires DO levels near saturation (Spence 1996) or that required by rearing juveniles (McMahon 1983).

Summary: For salmonid seaward migration, surface water DO should not be depressed below 7.0 mg/L or 80% saturation, whichever is greater.

Permitting and Monitoring

The majority of NPDES (11 of 18) issued by the Regional Board within the Russian River watershed contain requirements for monitoring dissolved oxygen in the effluent and/or the receiving water. Monitoring results are submitted to and reviewed by Regional Water Quality Control Board staff for compliance with permit conditions. Violations of permit requirements, such as receiving water oxygen limits, are followed up and investigated by Regional Board staff.

Analysis of LHR versus Water Quality Objective

Dissolved Oxygen Objective

The DO objective contained in the Water Quality Control Plan for the North Coast Region (Basin Plan) is as follows:

Dissolved oxygen concentrations shall conform to those limits listed in Table 3-1. For waters not listed in Table 3-1 and where dissolved oxygen objectives are not prescribed, the dissolved oxygen concentrations shall not be reduced below the following minimum levels at any time.

Waters designated WARM, MAR, or SAL	5.0 mg/L
Waters designated COLD	6.0 mg/L
Waters designated SPWN	7.0 mg/L
Waters designated SPWN during critical spawning	
and egg incubation periods	9.0 mg/L

Table 3-1 of the Basin Plan lists the following dissolved oxygen objective for the Russian River Hydrologic Unit (HU) and Laguna de Santa Rosa:

		Dissolved	
		Oxygen	
		(mg/L)	
		90%	50%
		Lower	Lower
	<u>Min</u>	Limit ³	Limit ²
Russian River HU			
(upstream) ⁸	7.0	7.5	10.0
(downstream) 9	7.0	7.5	10.0
Laguna de Santa Rosa	7.0	7.5	10.0

^{50%} upper and lower limits represent the 50 percentile values of the monthly means for a calendar year. 50% or more of the monthly means must be less than or equal to an upper limit and greater than or equal to a lower limit.

³ 90% upper and lower limits represent the 90 percentile values for a calendar year. 90% or more of the values must be less than or equal to an upper limit and greater than or equal to a lower limit

Russian River (upstream) refers to the mainstem river upstream of its confluence with Laguna de Santa Rosa.

Russian River (downstream) refers to the mainstem river downstream of its confluence with Laguna de Santa Rosa.

Because the Russian River HU and Laguna de Santa Rosa are specifically listed in Table 3-1 of the Basin Plan, the values in Table 3-1 apply within the Russian River watershed.

There are essentially three parts to the DO objective listed in Table 3-1 of the Basin Plan. The most straight forward portion is the minimum value criterion. The objective states that at no time shall the DO of surface waters be less than 7.0 mg/L. This is a minimum criterion and all values at all times shall be above this value. The second part of the objective is the 90% lower limit. This is defined as 90% of the surface water DO values collected during a calendar year must be > 7.5 mg/L (10% of the values during a calendar year could be \leq 7.5 mg/L). The final part of the objective is the 50% lower limit. This is defined to mean that 50% of the monthly means for surface water DO of a calendar year must be > 10.0 mg/L (50% of the monthly means during a calendar year could be \leq 10.0 mg/L).

Dissolved Oxygen Life History Requirements

Summarizing the DO requirements of the Species, migrating adults, rearing freshwater juveniles, and migrating smolts require DO levels of ≥ 7.0 mg/L. For no impairment to embryos and early larval stages and larval stages, EPA (1986) states that intragravel DO should be ≥ 8.0 mg/L, which corresponds to 11.0 mg/L in the overlying surface water (assuming a 3 mg/L loss in DO from the surface waters to the intragravel water). Excessive fine sedimentation of gravels could result in greater losses between surface water and the intragravel. An intragravel DO of 6.0 mg/L would result in slight impairment to embryos and early larval stages and larval stages, 5.0 mg/L moderate impairment, 4.0 mg/L severe impairment, and 3.0 mg/L acute mortality (EPA 1986).

Comparison of LHR and DO Objective

a. Migrating Adults, Freshwater Juveniles, and Migrating Smolts
For migrating adults, rearing freshwater juveniles, and migrating smolts, a DO objective
specifying a minimum of 7.0 mg/L in surface waters appears to provide adequate protection.

b. Embryo Incubation

i. minimum 7.0 mg/L

An objective specifying a minimum DO of 7.0 mg/L in surface waters will not ensure adequate protection of incubating embryos and early larval stages. Embryos encountering 7.0 mg/L would experience some impairment, however, it is likely that the intragravel DO would be would be less than the 7.0 mg/L observed in the overlying surface water. An intragravel DO of 5.0 mg/L would result in moderate impairment, 4.0 mg/L severe impairment, and 3.0 mg/L acute mortality.

ii. 90% lower limit

The 90% lower limit objective of 7.5 mg/L (90% of the values over the calendar year must be > 7.5 mg/L) will not ensure adequate protection for incubating embryos. While an intragravel DO of 7.5 mg/L may provide protection, intragravel DO concentrations are likely to be less than 7.5 mg/L when the surface water DO is 7.5 mg/L. Further, 10% of the time the DO could be less than 7.5 mg/L (and above 7.0 mg/L per the minimum value objective) again resulting in potentially unacceptable levels of impairment.

iii. 50% lower limit

The 50% lower limit objective prescribing that 50% of the monthly means for DO must be > 10 mg/L does not ensure that incubating embryos and early larval stages will be protected.

Because this objective is based on monthly means, there could be a month averaging as little as 7.0 mg/L which would not ensure protection of incubating embryos and early larval stages. Whether the 50% lower limit is protective depends on the specific DO values and their distribution throughout any given month.

In summary:

- 1. current Russian River DO objectives appear adequate in protecting adult migrants, freshwater juveniles, and migrating smolts
- 2. the Russian River objectives appear inadequate in protecting embryonic and larval stages of anadromous salmonids because they cannot guarantee adequate DO levels during these life stages. The 50% lower limit objectives relies on monthly averages and thus lacks the temporal specificity to assure protection. The 90% lower limit may allow DO levels to be too low during at least 10% of the time to assure protection.
- 3. the general Basin Plan DO objective (which does not apply to the Russian River HU) specifying a minimum of 9.0 mg/L in waters designated SPWN during critical spawning and egg incubation periods would likely provide a level of protection classified as slight production impairment. If there is excessive fine sedimentation of spawning redds, the assumed reduction of 3.0 mg/L from surface waters to the intragravel could be greater resulting in moderate or severe impairment. A minimum surface water value of 11.0 mg/L or 10 mg/L would likely provide full protection during the critical spawning and egg incubation periods.

Discussion of Alternatives

Several possible alternatives incorporating the above considerations are presented and discussed below, including maintaining the current narrative objective.

Alternative 1: Maintain the current DO objective contained in Table 3-1 of the Basin Plan.

That portion of the current DO objective specifying a 7.0 mg/L minimum is likely to protect migrating adults, freshwater juveniles, and migrating smolts. However, neither the minimum value or the 90% and 50% lower limits will ensure adequate DO levels for protection of incubating embryos and early larval stages and larval stages.

<u>Alternative 2:</u> Strengthen the current dissolved oxygen objective by specifying a level during the critical egg incubation periods throughout the Region.

Add a DO objective to the current general DO objective and Table 3-1 objectives that includes a minimum DO criterion of 10.0 mg/L during critical egg incubation and early larval stage periods in streams designated SPWN for salmonids. When natural conditions, such as temperature, make 10.0 mg/L unattainable, DO should be at saturation and efforts to reduce temperatures should be pursued.

The advantage to this approach is that it specifies a minimum numeric objective designed to meet the requirements of incubating embryos and early larval stages for all spawning salmonids in the Region.

<u>Alternative 2a</u>: Same as Alternative 2, but applies to surface waters designated RARE for an anadromous salmonid species.

Add a DO objective to current general DO objective and Table 3-1 objectives that includes a minimum DO criterion of 10.0 mg/L during critical egg incubation and early larval stage periods in streams designated SPWN for salmonids and RARE for an anadromous salmonid species. When natural conditions, such as temperature, make 10.0 mg/L unattainable, DO should be at saturation.

The advantage to this approach is that it specifies a minimum numeric objective designed to meet the requirements of incubating embryos and early larval stages for all anadromous salmonids species listed as threatened or endangered throughout the Region. A disadvantage is that areas with anadromous salmonid species without the RARE designation will not be afforded this level of protection.

Alternative 2b:

Same as Alternative 2 but only applies to the Russian River Hydrologic Unit and the Laguna de Santa Rosa and tributaries from its confluence with Santa Rosa Creek downstream.

Add a DO objective to the current DO objective in Table 3-1 for the Russian River HU and Laguna de Santa Rosa, downstream of its confluence with Santa Rosa Creek, that includes a minimum DO criterion of 10.0 mg/L during critical egg incubation and early larval stage periods in streams. When natural conditions, such as temperature, make 10.0 mg/L unattainable, DO should be at saturation.

The advantage to this approach is that it specifies a minimum numeric objective designed to meet the requirements of incubating embryos and early larval stages for all salmonid species in the Russian River HU and Laguna de Santa Rosa. A disadvantage is that other areas of the Region with spawning salmonids or anadromous salmonid species with the RARE designation would not be afforded this level of protection.

Staff Recommendations

- 1. Designate the Russian River HU, including its tributaries as RARE, recognizing the FESA listing and afford maximum protection of the Species.
- 2. Propose Alternative 2a to provide protection to embryos and early larval stages during the critical incubation period.

Justification

- 1. The Species are being studied intensively and current information has shown the Species to be as wide-spread in distribution and use in the watershed as previously thought. In lower gradient streams, salmonids migrate but only minimally use them for spawning or rearing. The higher gradient reaches are primary areas for salmonid spawning and rearing. Water quality, regardless of the gradient level, must be maintained at equivalent levels to ensure protection of the downstream use. Designating the entire watershed as RARE would ensure protection.
- 2. The current objective is not protective of salmonid embryos and early larval stages during incubation. Adding an objective for protection of those sensitive life stages would be protective. Applying the objective to the areas designated RARE would at first afford protection to the entire watershed while new data are being collected, and later afford the opportunity to de-designate areas if the non-use by that beneficial use is adequately documented.

Literature Cited

- Bjornn, T. C., and D. W. Reiser. 1991. Habitat requirements of salmonids in streams. Pages 83-138 *in* W. R. Meehan, editor. Influences of forest and rangeland management on salmonid fishes and their habitats. Special Publication 19. American Fisheries Society, Bethesda, Maryland.
- Brett, J. R. and J. M. Blackburn. 1980. Oxygen requirements for growth of young coho (*Oncorhynchus kisutch*) and sockeye (*O. nerka*) salmon at 15°C. Can. J. Fish Aquat. Sci. 38:399-404.
- Coble, D. W. 1961. Influence of water exchange and dissolved oxygen in redds on survival of steelhead trout embryos. Transactions of the American Fisheries Society 90:469-474.
- Dahlberg, M. L., D. L. Shumway, and P. Doudoroff. 1968. Influence of dissolved oxygen and carbon dioxide on swimming performance of largemouth bass and coho salmon. Journal of the Fisheries Research Board of Canada 25:49-70.
- Davis, D. E., J. Foster, C. E. Warren, and P. Doudoroff. 1963. The influence of oxygen concentration of the swimming performance of juvenile pacific salmon at various temperatures. Transactions of the American Fisheries Society 92:111-124.
- Davis, J. C. 1975. Minimal dissolved oxygen requirements of aquatic life with emphasis on Canadian species: a review. Journal of the Fisheries Research Board of Canada 32:2295-2332.
- Doudoroff, P., and C. E. Warren. 1965. Environmental requirements of fishes and wildlife: dissolved oxygen requirements of fishes. Oregon Agricultural Experiment Station Special Report 141.
- EPA (U.S. Environmental Protection Agency). 1986. Quality Criteria of Water 1986 (EPA Gold Book). U.S. Environmental Protection Agency, Office of Water Regulations and Standards, Criteria and Standards Division, Washington, D.C.
- Hallock, R. J., R. F. Elwell, and D. H. Fry, Jr. 1970. Migrations of adult king salmon *Oncorhynchus tshawytsca* in the San Joaquin Delta as demonstrated by the use of sonic tags. California Department of Fish and Game, Fish Bulletin 151.
- Herrmann, R. B., C. E. Warren, and P. Doudoroff. 1962. Influence of oxygen concentration on the growth of juvenile coho salmon. Transactions of the American Fisheries Society 91:155-167.
- McMahon, T. E. 1983. Habitat suitability index models: Coho salmon. U.S. Dept. Int., Fish Wildl. Serv. FWS/OBS-82/10.49.
- North Coast Regional Water Quality Control Board. 1996. Water quality control plan North Coast Region.
- ODEQ (Oregon Department of Environmental Quality). 1995. 1992-1994 Water Quality Standards Review. Standards and Assessment Section, ODEQ, Portland.
- Phillips, R. W., and H. J. Campbell. 1961. The embryonic survival of coho salmon and steelhead trout as influenced by some environmental conditions in gravel beds. Pages 60-73 *in* 14th annual report of the Pacific Marine Fisheries Commission, Portland, Oregon.

- Shumway, D. L., C. E. Warren, and P. Doudoroff. 1964. Influence of oxygen concentration and water movement on the growth of steelhead trout and coho salmon embryos. Transactions of the American Fisheries Society 93:342-356.
- Silver, S. J., C. E. Warren, and P. Doudoroff. 1963. Dissolved oxygen requirements of developing steelhead trout and chinook salmon embryos at different water velocities. Transactions of the American Fisheries Society 92:327-343.
- Spence, B.C., G. A. Lomnicky, R. M. Huges, and R. P. Novitzki. 1996. An ecosystem approach to salmonid conversation . TR-4501-96-6057. ManTech Environmental Research Services Corp., Corvallis, OR.

HYDROGEN ION CONCENTRATION (pH)

Background

The natural pH of surface waters can be altered to be too high or low for survival of aquatic organisms, however most impacts generally tend to lower the pH. The natural pH of surface waters can be acidic due to geologic or biological conditions, but acidic conditions are more frequently a function of anthropogenic activities (Spence 1996).

Direct impacts to fish from low pH waters are typically expressed as respiratory problems such as mucous clogging, increased ventilation, hypoxia, etc. and an increased likelihood of disease. Besides direct impacts to organisms, pH can influence the toxicity of dissolved materials such as cyanide, ammonia, and metallic salts (Bell 1986) resulting in synergistic and direct effects on biological systems. The pH threshold for adverse impacts is water quality dependent as well as species-dependent.

Life History Requirements (LHR)

The permissible range of pH for fish can depend on factors such as temperature, dissolved oxygen, prior acclimation, and concentrations of various mineral content (McKee et. al. 1963). Literature reviews conclude no species-specific requirements for pH. Generally however, fish are adversely affected by pH levels below 5.6 (Spence 1996) and waters with healthy fish fauna typically have pH values that fall between 6.7 and 8.3 (Bell 1986).

Permitting and Monitoring

All NPDES permits issued by the Regional Board within the Russian River watershed contain requirements for monitoring pH in the effluent and/or the receiving water. Monitoring results are submitted to and reviewed by Regional Water Quality Control Board staff for compliance with permit conditions. Violations of permit requirements, such as receiving water pH limits, are followed up and investigated by Regional Board staff.

Analysis of LHR versus Water Quality Objective

pH Objective

The Russian River pH objective contained in the Water Quality Control Plan for the North Coast Region is as follows:

"The pH shall conform to those limits listed in Table 3-1. For waters not listed in Table 3-1 and where pH objectives are not prescribed, the pH shall not be depressed below 6.5 nor raised above 8.5.

Changes in normal ambient pH levels shall not exceed 0.2 units in waters with designated marine (MAR) or saline (SAL) beneficial uses nor 0.5 units within the range specified above in fresh waters with designated COLD or WARM beneficial uses."

Table 3-1 of the *Water Quality Control Plan for the North Coast Region*, lists a maximum allowable pH value of 8.5 and minimum value of 6.5 for the Russian River watershed.

Staff Recommendation

The current Basin Plan water quality objective for pH is protective of the Species. No action is recommended at this time.

Justification

The pH water quality objective of between 6.5 and 8.5 supports the LHR for salmonid species within the Russian River. Further, the permitting process administered by the Regional Board appears sufficient in assuring pH levels will remain within the range required by Russian River salmonid species.

References Cited

- Bell, M. C., 1986. Fisheries handbook of engineering requirements and biological criteria. U.S. Army Corps. of Engineers, Office of the Chief of Engineers, Fish Passage Development and Evaluation Program, Portland, Oregon.
- McKee, J. E. and H. W. Wolf. 1963. Water Quality Criteria. California State Water Quality Control Board, Publication 3-A. Second Edition. Sacramento, CA.
- North Coast Regional Water Quality Control Board. 1996. Water quality control plan North Coast Region.
- Spence, B.C., G. A. Lomnicky, R. M. Huges, and R. P. Novitzki. 1996. An ecosystem approach to salmonid conversation . TR-4501-96-6057. ManTech Environmental Research Services Corp., Corvallis, OR.

TEMPERATURE

Background

Temperature is one of the most important factors in determining the success of salmonids and other aquatic life. Most aquatic organisms, including salmon and steelhead, are poikilotherms, meaning their temperature and metabolism are determined by the ambient temperature of water. Temperature therefore influences growth and feeding rates, metabolism, development of embryos and alevins, timing of life history events such as upstream migration, spawning, freshwater rearing, and seaward migration, and the availability of food. Temperature can also have a significant influence on the amount of oxygen dissolved in water. As the temperature of water increases, the amount of oxygen that can dissolve in water decreases.

Much of the information reported in the literature characterizes temperature requirements with terms such as "preferred" or "optimum" or "tolerable". Preferred is simply that which a particular species and/or life stage prefers, while the optimum temperature typically refers to that temperature at which an organism can best perform a specific activity. For example, there are reported optimum temperatures and/or ranges for migration, spawning, growth, swimming, etc. Tolerable temperature ranges refer to that range at which an organism can survive. Many studies have been conducted to determine what temperatures salmonids can tolerate. There are two basic ways to determine tolerance levels: 1) slow heating of fish to determine the critical thermal maximum (CTM), and 2) abrupt transfer of fish to hotter water to determine the incipient lethal temperature (ILT). In general, upper lethal temperatures determined by the CTM method tend to be higher than those determined by the ILT method. Some researchers do not use the above terms but simply report the temperature ranges for which the various life stages survive.

Such information is useful in determining temperature requirements, but generally does not consider adaptations to regional or local temperature regimes. Case in point is the Russian River watershed. This watershed is located near the southern (warm) end of the geographic range where many west coast anadromous salmonid species exist. There is little literature specific to the temperature requirements of Russian River salmonid species. Most of the research and experimentation regarding salmonid requirements is derived from fish stocks and experimentation in Washington, Canada, and Alaska. These areas have a cooler climate, different geology, a different type of vegetative climax community, different summer flow regimes, etc. than the Russian River watershed. It is likely that fish stocks have adapted to the regional temperature regimes they typically experience. Similarly, Russian River salmonids have probably adapted to their regional temperature regime, which is warmer than that experienced by their northern cousins. Therefore, some caution should be used when applying temperature requirements derived from studies utilizing fish stocks from a cooler environment to Russian River salmonids species. Because of this, some of the best information on Russian River salmonid habitat requirements may come from local fisheries experts, data, and observations. The California Department of Fish and Game and the Sonoma County Water Agency (SCWA) have collected a substantial amount of temperature data from many of the Russian River tributaries.

One of the more difficult components to quantify is the effect food availability has on temperature tolerances for rearing salmonids. This is particularly true for steelhead. Steelhead can survive higher summer temperatures if plentiful food is available to support a higher metabolic rate. If the stream supports a good level of primary and secondary production, then a numeric temperature objective specific to the Russian River may be higher than research based in colder climates would indicate, If however, insufficient habitat and food production exists, higher temperatures could be detrimental.

It is likely that summertime temperatures of the Russian River and it's tributaries have been altered upward during the past 50 years. Land use activities, water withdrawals and changes in flow, dam construction and water releases, point source discharges, and natural factors have contributed to the change. As a result, to maintain a cold water fishery in the Russian River and its tributaries and protect the listed salmonid species, there is likely little room for further increases in temperature.

Life History Requirements (LHR)

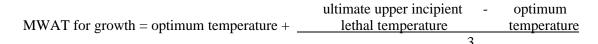
Literature reviews were conducted to determine temperature requirements for the various life stages of steelhead trout (*Oncorhynchus mykiss*), coho salmon (*Oncorhynchus kisutch*), and chinook salmon (*Oncorhynchus tshawytscha*). When possible, species specific requirements were summarized by four life stages: migrating adults, embryo incubation and fry emergence, freshwater rearing, and seaward migration. Some of the references reviewed covered salmonids as a general class of fish, while others were species specific.

Temperature Criteria For Freshwater Fish: Protocol and Procedures (EPA 1977)

This EPA document discusses development of criteria for maximum weekly average temperatures (MWAT) and short-term or daily temperature exposure criteria.

Maximum Weekly Average Temperatures

MWAT is essentially the upper temperature that an organism can withstand over the long term and maintain healthy populations. MWAT is defined in EPA (1977) as "... the mathematical mean of multiple, equally spaced, daily temperatures over a 7-day consecutive period." MWATs are typically developed for the growth phase of fish life, as growth appears to be the most sensitive function and it integrates many physiological functions. To calculate the MWAT the following equation is used:



This equation uses the physiological optimum temperature, in this case for growth, and the ultimate upper incipient lethal temperature. The latter temperature is the "breaking point" between the highest temperature to which a fish can be acclimated and the lowest of the extreme upper temperatures that will kill the warm-acclimated fish.

EPA (1977, 1986) calculates a growth MWAT of 64 °F for juvenile coho salmon. This value could vary slightly depending on the optimum and ultimate upper incipient lethal temperatures used in the calculation. The EPA (1977) document does not report an MWAT for chinook or steelhead, although there is a reported MWAT of 66 °F for rainbow trout.

Short-Term Maximum Temperature

It is recognized that fish can withstand short-term exposure to temperatures higher than those required day in and day out without significant adverse effects. The short-term maximum temperature represents this temperature and is calculated using the following formula:

Temperature ($^{\circ}$ C) = (log time (min) - a)

b

For the daily maximum the equation would use 1440 minutes. The constants "a" and "b" are intercept and slope, respectively, derived from each acclimation temperature for each species. The result of this calculation is the temperature at with there is 50% survival. A safety factor of 2 $^{\circ}$ C is subtracted to calculate the temperature at which 100% survive.

For juvenile coho salmon, when the acclimation temperature is 20 $^{\circ}$ C, a = 20.4022 and b = -0.6713 and the short-term maximum temperature is calculated to be 23.7 $^{\circ}$ C or 74.7 $^{\circ}$ F. EPA (1977) does not calculate a short-term maximum temperature for chinook or steelhead, although there is a reported short-term maximum temperature value of 75 $^{\circ}$ F for rainbow trout. Using data in EPA (1977) juvenile chinook would have a daily maximum temperature of approximately 74 $^{\circ}$ F.

A. Adult Migration – mid-October to mid-May for all three Species combined

Salmon and trout respond to temperatures during their upstream migration (Bjornn and Reiser 1991). Delays in migration have been observed for temperatures that were too cold and too warm. Most salmonids have evolved with the temperature regime they historically used for migration and spawning, and deviations from the normal pattern can affect survival (Spence 1996).

Upstream migration of adult salmonids in the Russian River occurs during a stream temperature transition period. Migration begins when the warmer summer period is waning, the cooler temperatures of fall are being felt, and river temperatures are generally falling. Chinook enter the Russian River system first, beginning as early as mid-September and continuing through mid-December. Coho can begin entering the Russian River in mid-October and continue through mid-February. Steelhead begin migrating in mid-November and continue through mid-March.

Salmonids - general

Most salmonids typically migrate at temperatures less than 57 °F (Spence 1996) with migration being blocked or delayed at temperatures above 70 °F (Bell 1986).

Coho

Adult coho prefer to migrate between 45 and 60 $^{\circ}$ F (Reiser & Bjornn 1979; Bell 1986). Migration is reported to begin at < 50 $^{\circ}$ F (Allen 1959) and delayed at 70 $^{\circ}$ F (Bell 1986). EPA and NMFS (1971) report the upper incipient lethal temperature to be 70 $^{\circ}$ F.

Steelhead

Upstream migration is limited when the temperature is > 70 °F (Lantz 1971 cited by ODEQ 1995).

Chinook

The normal temperature range for migration is between 51 and 67 $^{\circ}$ F (Bell 1986; Bjornn and Reiser 1991). ODEQ (1995) reported a preferred range of 36-67 $^{\circ}$ F and migration blocked at 70 $^{\circ}$ F (EPA and NMFS 1971).

Summary:

From the literature, temperatures greater than 70 °F block migration. Chinook appear able to tolerate slightly higher stream temperatures during migration than coho (51-67 °F versus 45-60 °F). There are little data for the requirements of steelhead. Temperatures up to the 60-65 °F range are likely to allow upstream migration of the three Species.

B. Spawning – October to mid-May for all three Species combined

The timing of salmonid spawning has likely evolved in response to water temperatures before, during and after spawning. The various native fish stocks each appear to have chosen a unique time and temperature for spawning to maximize spawning success (Spence 1996). Intuitively, the temperatures required for spawning should be close to those required for embryo incubation as these two events occur so close in time.

Spawning typically begins after flows have increased from winter rains and stream temperatures have decreased. Coho can begin spawning as soon as they reach natal spawning grounds, typically December through February. Steelhead spawning can begin in mid-December and continue through mid-May, with the peak in January through March. Chinook spawning typically occurs from October through January.

Spence (1996) reports that salmonid spawning has been observed at 33-57 °F but most spawn between 37 and 57 °F. The following summarizes preferred spawning temperatures reported by Bell (1986):

	preferred spawning temperature
coho	40 - 49 °F
steelhead	39 - 49 °F
chinook	42 - 57 °F

Coho

Hassler (1987) reports that coho spawn between 42 and 53 °F. Some report coho surviving spawning at 36-57 °F (Murray and McPhail 1988) and 34-57 °F (Murray et al. 1990). ODEQ (1995) reports that coho prefer temperatures of 40-49 °F for spawning and EPA (1977, 1986) reports a maximum weekly average of 50 °F.

Chinook

Wilson et al. (1987) reports a tolerable temperature range of 41-57 °F for chinook spawning while Murray and McPhail (1988) report a survival range of 36-57 °F. Spawning has been observed at 50-63 °F (Shepherd et al. 1986). ODEQ (1995) reported that chinook prefer 42-55 °F and that spawning is inhibited at 60 °F. EPA and NMFS (1971) recommend 45-55 °F for spawning.

Summary:

The reported preferred range for coho spawning is 40-57 °F, for steelhead 39-49 °F, and chinook 36-57 °F. Chinook spawning may be inhibited at 60 °F. A temperature range of 40-57 °F should protect Species spawning.

C. Embryo Incubation and Fry Emergence – December to mid-June for all three Species combined

It is critical that embryo and fry emergence stages have the proper environmental conditions, including temperature, as these life stages are essentially immobile and unlike juveniles and adults they cannot migrate to areas where conditions are acceptable. Water temperature during incubation affects the rate of embryo development, intragravel dissolved oxygen, and survival. Generally, the warmer the water the faster the development time (within an acceptable range after which survival is affected), the shorter the incubation period, and the sooner emergence occurs. Incubation temperatures can also effect the size of hatching alevins (Bjornn and Reiser 1991). Because spawning and embryo incubation are so closely linked in time, they have similar temperature requirements.

Embryo incubation begins anytime after spawning has commenced. For coho, incubation generally begins in December and can last through mid-April, with the peak December through March. For steelhead, incubation can begin in mid-December and last until mid-June with the peak January through March. The incubation period for chinook is generally October through March.

Coho

Bell (1986), Hassler (1987), and ODEQ (1995) report a preferred temperature range of 40-56 °F for coho embryo incubation. Ranges for which survival of embryos are reported include 35-57 °F (Murray and McPhail 1988) and 34-57 °F (Murray and Beacham 1990). EPA (1977, 1986) recommends a short-term maximum temperature of 55 °F for incubation. Fifty percent (50%) mortality was reported when the temperature was >56 °F (Spence 1996).

Steelhead

Bell (1986) reports a preferred temperature of 50 °F.

Chinook

Bell (1986) and Bjornn and Reiser (1991) recommend a temperature range of 41-58 °F for chinook. Murray and McPhail (1988) report a survivable range of 35-57 °F, while Wilson et al. (1987) reports a tolerance range of 32-61 °F. Highest survival occurs at 53-57.5 °F (CDWR 1988) and ODEQ (1995) specifies a preferred range of 40-55 °F.

Summary:

The reported range for successful incubation of coho embryos is 34-56 °F. The reported preferred temperature for steelhead is 50 °F. For chinook the reported range is 32-57 °F. Temperatures below 56 °F and above 34 °F should protect incubating embryos of the Species.

D. Freshwater Rearing – Continuously throughout the 12 months of the year for all three Species combined

As a coldwater fish, salmonids have defined temperature requirements during rearing. Temperature affects metabolism, behavior, and survival of fish as well as other aquatic organisms which may be food sources. Temperatures in salmonid streams vary daily, seasonally, annually, and spatially within a river system. Humans can alter temperature patterns by modifying riparian vegetation, altering flow regimes by removing water or releasing water from reservoirs, and allowing discharges.

In the Russian River system, young coho and steelhead generally rear in the freshwater environment anywhere between one and four years before migrating to the ocean. Young chinook have a different strategy. After hatching, they reside in the freshwater environment for several months before migrating to the estuary and ultimately the ocean. The chinook freshwater rearing period is generally February through May.

As mentioned previously, many studies have been conducted to determine what temperatures salmonids can tolerate with two basic approaches to determine tolerance levels: slow heating of fish to determine the critical thermal maximum (CTM) and abrupt transfer of fish to hotter water to determine the incipient lethal temperature (ILT). The upper ILT for anadromous salmonids ranges from 73 to 84 °F depending on species and acclimation temperatures. Although some salmonids can survive high temperatures, conditions are generally life-threatening when temperatures exceed 73 to 77 °F (Bjornn and Reiser 1991), and they avoid such temperatures by migrating to cooler areas if they can. Anecdotal evidence indicates that deep pools were (historically) the summer rearing habitat and not cool water surface flow in the mainstem. In small streams with little shade and flows less than 1 m³/s, daily summer temperatures can fluctuate as much as 59 °F (Meehan 1970; Bjornn 1978). Yet, salmonids can survive temperatures approaching the upper lethal temperature if the exposure is for only a short period of time before returning to the optimum range (Bjornn and Reiser 1991).

<u>species</u>	preferred range	<u>reference</u>
coho	54 - 57 °F	Brett 1952
steelhead	50 - 55 °F	Bell 1986
chinook	54 - 57 °F	Brett 1952

<u>species</u>	<u>lethal temp.</u>	<u>reference</u>	<u>technique</u>
coho	79 °F	Brett 1952	$ILT^{(*)}$
	84 °F	Becker and Genoway 1979	CTM ^(**)
steelhead	75 °F	Bell 1986	
chinook	79 °F	Brett 1952	$ILT^{(*)}$

^(*) incipient lethal temperature

.)

^(**) critical thermal maximum

Coho

Hassler (1987) reported an upper thermal limit of 78 °F and a preferred range of 50-58 °F for coho. ODEQ (1995) reported a preferred range of 54-59 °F. CDWR (1988) reported that this range inhibits parr to smolt conversion. The MWAT for juvenile coho salmon is calculated to be 64 °F and the short-term daily maximum temperature is calculated to be 75 °F (EPA 1977, 1986).

Steelhead

Bell (1986) reports an optimum range of 45-58 °F. ODEQ (1995) reported that steelhead were found between 55 and 66 °F and avoided waters > 71 °F. No MWAT or short-term maximum temperature was reported in EPA (1977). However, for rainbow trout, the calculated MWAT is 66 °F and the short-term daily maximum is 75 °F.

Chinook

A preferred range of 45-58 °F and upper lethal level of 77 °F is reported by Bell (1986). ODEQ (1995) reported that positive growth occurred for temperatures between 40-66 °F and that the maximum temperature should not be above 72 °F. Armour (1991) reported maximum production between 50-60 °F. Chinook can tolerate between 36-61 °F as reported by Wilson et al. (1987). The upper lethal long-term exposure is reported to be 78.5 °F by CDWR (1988). Using data in EPA (1977) juvenile chinook would have calculated daily maximum temperature of approximately 74 °F.

Summary:

The upper lethal temperature for young coho and chinook is reported to be around 77-79 $^{\circ}$ F and around 75 $^{\circ}$ F for steelhead. The temperature ranges for which coho have been observed or survived is 50-58 $^{\circ}$ F, for steelhead 50-66 $^{\circ}$ F, and 54-61 $^{\circ}$ F for chinook. The MWAT for coho is calculated to be 64 $^{\circ}$ F and the daily maximum temperature is 75 $^{\circ}$ F. The daily maximum for chinook is calculated to be 74 $^{\circ}$ F. A maximum 7-day average stream temperature of 64 $^{\circ}$ F and a daily maximum temperature of 75 $^{\circ}$ F will likely protect all three Species.

E. Seaward Migration – January to mid-June for all three Species combined

The timing of seaward migration appears to be tied to the photoperiod but streamflow, temperature, and growth may play a role (Bjornn and Reiser 1991). Spring is usually the time of year when seaward migration occurs as streams still have adequate flow from winter rains or snowmelt to move fish to higher order streams for transport to the ocean.

After spending at least one season rearing in freshwater, and sometimes longer, juvenile coho and steelhead migrate to the ocean environment. This migration generally occurs from February through mid-June with the peak in April. Young chinook spend only a couple months in freshwater before migrating to the ocean between March and mid-June.

Specific temperature requirements of salmonids migrating to the ocean are not well documented (Spence 1996). Bell (1986) reports a preferred range of 42-62 °F for coho seaward migrants. The downstream migration of chinook is prevented at temperatures > 70 °F (CDWR 1988).

Summary:

Coho have a preferred temperature range of 42-62 °F. Temperatures in the range of 42-62 °F should provide protection for the downstream migration. Chinook downstream migration appears to be prevented at temperatures greater than 70°F (CDWR 1988). Optimal temperature ranges for steelhead are not well documented.

Literature review summaries are presented in the following tables.

Table 1. Summary of literature review for temperature requirements of coho salmon.

Life Stage	Summary of interacture review for temperature requirements of cono samion.
Ene stage	6 45 60°E (D. ' 0 D' 1070 D 11 1006)
	prefer: 45-60°F (Reiser & Bjornn 1979, Bell 1986)
adult	migration delayed @ 70°F (Bell 1986)
migration	migration begins at <50°F (Allen 1959)
	upper incipient lethal: 70°F (EPA & NMFS 1971)
	prefer: 40-49°F (Bell 1986)
	prefer: 42-53°F (Hassler 1987)
	prefer: 40-49°F (ODEQ 1995)
spawning	survive: 36-57°F (Murray & McPhail 1988)
	survive: 34-57°F (Murray et al. 1990)
	maximum weekly average: 50°F (EPA 1977, 1986)
	prefer: 40-56°F (ODEQ 1995, Bell 1986, Hassler 1987)
embryo	survive: 35-57°F (Murray & McPhail 1988)
incubation/	survive: 34-57°F (Murray & Beacham 1990)
fry emergence	short-term maximum: 55°F (EPA 1977, 1986)
	50% mortality at >56°F (Spence 1996)
	prefer: 54-57°F, incipient lethal: 79°F (Brett 1952)
juvenile	prefer: 50-58°F, upper thermal limit: 78°F (Hassler 1987)
rearing	54-59°F inhibited parr to smolt (CDWR 1988)
	prefer: 54-59°F (ODEQ 1995)
	MWAT: 64 °F, daily maximum: 75 °F (EPA 1977, 1986)
seaward	prefer: 45-62°F (Bell 1986)
migration	Smolt: 48°-59°F (Rich 2000, pers comm)

Table 2. Summary of literature review for temperature requirements of chinook salmon.

Life Stage	of interature review for temperature requirements of chimook saimon.
	normal range: 51-67°F (Bell 1986, Bjornn & Reiser 1991)
adult	blocked at 70°F (EPA & NMFS 1971)
migration	prefer: 36-67°F, blocked at 70°F (ODEQ 1995)
	prefer: 42-57°F (Bell 1986)
	observed: 50-63°F (Shepherd et.al. 1986)
	survive: 36-57°F (Murray & McPhail 1988)
spawning	recommend: 45-55°F (EPA & NMFS 1971)
	tolerance: 41-57°F (Wilson et.al. 1987)
	prefer: 42-55°F; inhibited @ 60°F (ODEQ 1995)
	recommend: 41-58°F (Bell 1986, Bjornn & Reiser 1991)
embryo	survive: 35-57°F (Murray & McPhail 1988)
incubation/	tolerance: 32-61°F (Wilson et.al. 1987)
fry emergence	highest survival: 53-57.5 °F (CDWR 1988)
	prefer: 40-55°F (ODEQ 1995)
	prefer: 54-57°F, incipient lethal: 79°F (Brett 1952)
	prefer: 45-58 °F; upper lethal: 77°F (Bell 1986)
juvenile rearing	50-60°F max. production (Armour 1991)
	upper lethal for long-term exposure: 78.5 °F (CDWR 1988)
	tolerance: 36-61°F (Wilson et.al. 1987)
	positive growth: 40-66°F, upper maximum: 72°F (ODEQ 1995)
	daily maximum: 74°F (EPA 1977, 1986)
seaward migration	45°-55.9-55.9° F (Rich 2000, pers comm)
	prevented @ > 70°F (CDWR 1988)

Table 3. Summary of literature review for temperature requirements of steelhead trout.

Life Stage	
adult	movement limited @ >70°F (Lantz 1971 cited by ODEQ 1995)
migration	
	prefer: 39-49°F (Bell 1986)
spawning	
embryo	prefer: 50°F (Bell 1986)
incubation/	
fry emergence	
juvenile	prefer: 50-55°F, optimum: 45-58°F, upper lethal: 75°F (Bell 1986)
rearing	found at 55-66°F; avoid >71°F (ODEQ 1995)
seaward	Smolt: 44.5°-42.3° F (Rich 2000, pers comm)
migration	

Analysis of LHR versus Water Quality Objective

Temperature Objective

The temperature objective contained in the *Water Quality Control Plan for the North Coast Region* (Basin Plan) is:

"The natural receiving water temperature of intrastate waters shall not be altered unless it can be demonstrated to the satisfaction of the Regional Water Board that such alterations in temperature does not adversely affect beneficial uses.

At no time or place shall the temperature of any COLD water be increased by more than 5°F above natural receiving water temperature.

At no time or place shall the temperature of WARM intrastate waters be increased more than 5°F above natural receiving water temperature."

The current designated beneficial uses which protect the listed anadromous Species within the Russian River watershed are: Cold Freshwater Habitat (COLD), Migration of Aquatic Organisms (MIGR), and Spawning, Reproduction, and/or Early Development (SPWN). The RARE (Rare, Threatened, or Endangered Species) beneficial use is currently not designated, however, given the recent listing of the Species as Threatened under the Federal Endangered Species Act (ESA), it is recommended that the RARE designation be added to the Russian River.

The immediate concern is whether the current narrative temperature objective is adequate in protecting the Species. USEPA has advised the State Water Resources Control Board that the current narrative temperature objective for the North Coast Region may be too general to be protective of salmonids. Federal guidance directs protection for the most sensitive species in a particular water body by season. It

appears that the current temperature objective could be improved to provide increased protection of the Species. The objective states that the natural temperature of receiving waters shall not be altered unless it can be demonstrated that such an alteration will not adversely affect beneficial uses. The original intent and the common practice has been to consider background or upstream as "natural". However, there is a concern whether what is "natural" or background today can protect the Species as there have been incremental modifications in the watershed which have likely modified background conditions. It is likely that watershed modifications over the past 50 years have gradually altered "natural" to what we observe today and that the objective is protecting the current "natural" temperature level not the historical one. Under this scenario there is a danger that one day we will be protecting a temperature regime that may not support the Species. Therefore, better protection would be provided by specifying numeric temperature values, whether as objectives or goals, which support actual life stages of the Species.

There are several considerations in specifying numeric temperature criteria.

1. What should the numeric temperature objective or objectives be? The three species have slightly different temperature requirements but they are very similar both across species and across critical life cycle stages. Logically, one could choose the temperature requirement for each life stage that is protective for all three species. This approach can be simplified by the fact that the life stages of spawning, egg incubation, and fry emergence have similar temperature requirements as do the life stages of adult migration, freshwater rearing, and seaward migration.

In 1995, the Oregon Department of Environmental Quality (DEQ) concluded an extensive analysis of their temperature standard. The final report, 1992-1994 Water Quality Standards Review (ODEQ 1995), contains an extensive literature review, temperature standard alternatives, a technical analysis and evaluation, a policy analysis, and recommendations. Their analysis seems to be thorough and well thought out. The report recommends a 7-day average of maximum daily stream temperature (note: the EPA MWAT uses a 7-day average of average daily stream temperatures) to be less than 64 °F for salmonid streams except during the occurrence of salmonid spawning, egg incubation, and fry emergence at which times the maximum stream temperature shall not exceed 55 °F, also measured as a 7-day average of maximum stream temperatures.

Adult Migration, Freshwater Rearing, and Seaward Migration

It appears that a MWAT of 64 °F and an short-term daily maximum of 75 °F would protect the Species during adult migration, freshwater rearing and seaward migration. While migration is reported to be blocked at 70 °F and the allowable maximum would be 75 °F, the MWAT would preclude stream temperatures from being above 70 °F for significant portions of the day. A MWAT of 64 °F and a short-term daily maximum of 75 °F is consistent with temperature requirements found in the literature and the ODEQ report.

Spawning, Embryo Incubation, and Fry Emergence

An MWAT of 56 °F during spawning, egg incubation, and fry emergence should protect the Species during these critical periods. This value is consistent with literature findings and the ODEQ report. The North Coast Regional Board Basin Plan temperature threshold for upper reaches of the Trinity River during pre-spawning and spawning is 56 °F.

- 2. How should the stream temperature objective to be measured? There are several options: a daily maximum temperature value, an average daily maximum temperature, a 7-day moving average of the <u>average</u> daily stream temperatures (i.e. MWAT), a 7-day moving average of the <u>maximum</u> daily stream temperatures, a combination of an average measurement and an absolute maximum, or some other measure of stream temperature. As discussed above, a MWAT is specifically calculated as a 7-day moving average of the <u>average</u> daily stream temperatures. Averaging temperatures over 7-day periods provides an indicator of more prolonged conditions and a daily maximum provides an instantaneous measure of protection. A MWAT with a short-term daily maximum is appropriate and together should provide protection.
- 3. Where at any given sampling point should temperature be measured? During periods of higher flow, such as late fall, winter and early spring, stream temperature is most likely vertically homogenous in a stream and temperature can be measured nearly anywhere in flowing water. However, during summer months when stream flows are low, some reaches may become thermally stratified. During such periods, temperature may be measured at the stream bottom rather than the surface as fish are capable of moving to these cooler areas or thermal refugia.
- 4. When in time should the temperature thresholds that vary with life stages be applied? There are basically three choices, apply them to specific calendar dates (e.g. 56 °F applies October 1 April 30), apply them based on the activity actually occurring (e.g. 56 °F applies during spawning, egg incubation, and fry emergence) or a combination of the two (e.g. 56 °F applies October 1 April 30 or if spawning, embryo incubation, or fry emergence is occurring). The latter option appears appropriate as it provides definitive application dates, yet protects the activity if it occurs outside the normal time periods. It may not be possible or feasible to determine when activities are occurring.
- 5. Where within the watershed should the numeric temperature thresholds be applied and monitored? Options include applying new objectives across the entire watershed, to portions of the mainstem and all tributaries, to only some tributaries, to specific reaches within tributaries, only to reaches where the Species are present or were historically present, or a combination of historical presence and historical/present conditions, or where attainment of the objectives are possible.

It has been documented that the main stem Russian River temperature and flow regimes have been significantly altered from historic conditions. Prior to the beginning of Eel River diversion flows in 1908, the Russian River did not have extensive summertime flows as it does today. The main channel dried to a trickle with deep pools, sloughs, and backwater areas providing fish habitat and thermal refugia. This is in stark contrast to the river today which generally maintains a summer-long flow around 200 cfs as a result of Eel River diversions and water releases from Lake Mendocino and Lake Sonoma. For the most part, the thermal refugia supplied by deep pools and sloughs have been eliminated by the continual summer flows. It is reported that summer temperatures between Hopland and Cloverdale cause salmonid stress, and high temperatures below Cloverdale prevent juvenile salmonids from using the river (SEC 1996). Portions of the main stem Russian River cannot support a cold water fishery during the summer months and newly proposed temperature objectives for the nonspawning period (summer) probably should not be applied to the entire main stem of the Russian River. There is a question of whether newly proposed temperature objectives to protect the Species can be met in many tributaries during the summer as flow, temperature, and habitat of many tributaries may have been altered over the past 90 years. Several options as to where to apply new objectives are discussed in the alternatives.

6. Other considerations include allowing variances due to excessively high air temperatures and/or low stream flow (drought) conditions. Oregon DEQ allows variances under both conditions. Specifically, if the stream flow falls below the lowest 7-day flow level that recurs on the average once every 10 years (7Q10 level), an exceedance of the temperature objective is not considered a violation. Likewise, if stream temperatures exceed the objective while the air temperature is higher than the 90 percentile level over the historical record for the warmest 7-day period of the year, it will not be considered a violation. Finally, if anthropogenic sources prevent achievement of temperature objectives, should this trigger development of temperature management plans aimed at reducing stream temperature with measures such as increasing stream shading, reducing summer withdrawals, increasing cold water releases from reservoirs, etc?

Permitting and Monitoring

The majority of NPDES permits (10 of 18) issued by the Regional Board within the Russian River watershed contain requirements for monitoring temperature in the effluent and/or the receiving water; two of those dischargers have maximum temperature limits in their permits. Monitoring results are submitted to and reviewed by Regional Water Quality Control Board staff for compliance with permit conditions. Violations of permit requirements, such as receiving water temperature limits, are followed up and investigated by Regional Board staff.

Discussion of Alternatives

Several possible alternatives incorporating some of the above considerations are presented and discussed below, including maintaining the current narrative objective.

<u>Alternative 1:</u> Maintain the current temperature objective.

The current temperature objective states that the natural receiving water temperature shall not be altered unless it can be demonstrated to the satisfaction of the Regional Water Board that such an alteration in temperature does not adversely affect beneficial uses. Additionally, at no time shall the temperature of any COLD water be increased by more than 5 °F above natural receiving water temperature.

This objective is not fully protective, since it is not designed to specifically protect the critical life stages of the listed anadromous salmonid Species in the Russian River watershed. Further, as discussed above, there is some question as to what constitutes "natural" and whether protecting the temperature regime observed today will protect the Species now or in the future.

Alternative 2: Strengthen the current temperature objective by applying specific numeric criteria as goals and times of application throughout the Region based on the occurrence of specific life stage activities.

In addition to the current temperature objective, the following goal or objective would be added to all streams designated COLD:

The natural receiving water temperatures shall not exceed 64 °F, measured as a 7-day average of daily average stream temperatures (MWAT). Additionally, the maximum daily temperature shall not exceed 75 °F. Exceptions to this objective are that from November 1 through April 30 or when anadromous salmonid species are engaged in

spawning, embryo incubation, or fry emergence, the maximum stream temperature shall not exceed 56 °F, measured as a 7-day average of daily average stream temperatures (MWAT). If there are insufficient data to establish a 7-day average of daily average temperatures, 64 °F or 56 °F shall be applied as an instantaneous maximum. Additionally, at no time shall the temperature be increased by more than 5 °F above natural receiving water temperatures. If anthropogenic sources prevent achievement of the 64 °F MWAT and 75 °F daily maximum temperature objectives, efforts should be made to develop temperature management plans aimed at reducing stream temperatures.

The advantage to this approach is that it specifies numeric objectives designed to meet critical life stages of the Species while those life stages are occurring and provides this protection to all coldwater species. A disadvantage is that the 64 °F summer time requirement may not be attainable under current conditions within portions of the Region. Data analysis by Regional Board staff indicates that for years 1997, 1998, & 1999, over 90% of the Russian River tributaries exceeded the 64 °F summer time requirement.

Alternative 2a: Same as Alternative 2, but applies to surface waters designated RARE for an anadromous salmonid species.

In addition to the current temperature objective, the following goal or objective would be added to all streams designated RARE for an anadromous salmonid species (the COLD designation would logically apply):

The natural receiving water temperatures shall not exceed 64 °F, measured as a 7-day average of daily average stream temperatures (MWAT). Additionally, the maximum daily temperature shall not exceed 75 °F. Exceptions to this objective are that from November 1 through April 30 or when anadromous salmonid species are engaged in spawning, embryo incubation, or fry emergence, the maximum stream temperature shall not exceed 56 °F, measured as a 7-day average of daily average stream temperatures (MWAT). If there are insufficient data to establish a 7-day average of average temperatures, 64 °F or 56 °F shall be applied as an instantaneous maximum. Additionally, at no time shall the temperature be increased by more than 5 °F above natural receiving water temperatures. If anthropogenic sources prevent achievement of the 64 °F MWAT and 75 °F daily maximum temperature objectives, efforts should be made to develop temperature management plans aimed at reducing stream temperatures.

This alternative applies only to streams designated RARE for an anadromous salmonid species. The advantage to this approach specifies numeric objectives designed to meet critical life stages of listed anadromous salmonid species and affords this protection to all listed anadromous salmonid species. A disadvantage is that it is not fully protective of all salmonid fish, since areas with coldwater species without the RARE designated will not be afforded this level of protection. There may be areas within the Region where the summer time temperature requirement of 64 °F may not be attained under current conditions.

Alternative 2b: Same as Alternative 2 but only applies to streams in the Russian River Hydrologic Unit, excluding the Laguna de Santa Rosa upstream of its confluence with Santa Rosa Creek.

In addition to the current temperature objective, the following goal or objective would be added to streams on the Russian River Hydrologic Unit, excluding the Laguna de Santa Rosa upstream of its confluence with Santa Rosa Creek:

The natural receiving water temperatures shall not exceed 64 °F, measured as a 7-day average of daily average stream temperatures (MWAT). Additionally, the maximum daily temperature shall not exceed 75 °F. Exceptions to this objective are that from November 1 through April 30 or when anadromous salmonid species are engaged in spawning, embryo incubation, or fry emergence, the maximum stream temperature shall not exceed 56 °F, measured as a 7-day average of daily average stream temperatures (MWAT). If there are insufficient data to establish a 7-day average of average temperatures, 64 °F or 56 °F shall be applied as an instantaneous maximum. Additionally, at no time shall the temperature be increased by more than 5 °F above natural receiving water temperatures. If anthropogenic sources prevent achievement of the 64 °F MWAT and 75 °F daily maximum temperature objectives, efforts should be made to develop temperature management plans aimed at reducing stream temperatures.

The Laguna de Santa Rosa upstream of its confluence with Santa Rosa Creek is exempt as this stream reach does not appear to support the Species. However, tributaries to the Laguna do support the Species. The advantage to this approach is that it specifies numeric objectives designed to meet critical life stages of the Species while those life stages are occurring for nearly all of the Russian River watershed. A disadvantage is that is not fully protective regionally, since only Russian River watershed Species would be afforded this level of protection. There may be areas within the Russian River watershed where the summer time temperature requirement of 64 °F may not be attained under current conditions.

Alternative 2c:

Same as Alternative 2, but only applies to streams in the Russian River Hydrologic Unit, excluding the main stem Russian River below Cloverdale and Laguna de Santa Rosa upstream of its confluence with Santa Rosa Creek from the 64 °F temperature requirement. The approach taken in this alternative (2c) would be adequate if it included protection for migrating salmonids (both smolts and adults) in the Russian River below Hopland.

In addition to the current temperature objective, the following goal or objective would apply to streams in the Russian River Hydrologic Unit, excluding the main stem Russian River below Cloverdale and the Laguna de Santa Rosa mainstem upstream of its confluence with Santa Rosa Creek from the 64 °F temperature requirement:

The natural receiving water temperatures shall not exceed 64 °F, measured as a 7-day average of daily average stream temperatures (MWAT). Additionally, the maximum daily temperature shall not exceed 75 °F. Exceptions to this objective are that from November 1 through April 30 or when anadromous salmonid species are engaged in spawning, embryo incubation, or fry emergence, the maximum stream temperature

shall not exceed 56 °F, measured as a 7-day average of daily average stream temperatures (MWAT). If there are insufficient data to establish a 7-day average of daily average temperatures, 64 °F or 56 °F shall be applied as an instantaneous maximum. Additionally, at no time shall the temperature be increased by more than 5 °F above natural receiving water temperatures. If anthropogenic sources prevent achievement of the 64 °F MWAT and 75 °F daily maximum temperature objectives, efforts should be made to develop a temperature management plan. Planning should be aimed at reducing stream temperatures and framing water quality objectives in consideration of the timing of the Species' life history events.

The main stem Russian River below Cloverdale and the mainstem Laguna de Santa Rosa upstream of its confluence with Santa Rosa Creek would be exempt from the 64 °F temperature requirement as these reaches generally have stream temperatures greater than 64 °F between June 1 and September 30. A disadvantage is that it is not fully protective, since only a portion of the main stem Russian River would be afforded this level of protection. Even when exempting the above mentioned reaches, there may be areas within the Russian River watershed where the summer time temperature requirement of 64 °F may not be attained under current conditions.

Alternative 2d: Retain the current temperature objective except during periods of spawning, egg incubation, and fry emergence where numeric temperature objectives would apply to protect these critical life stages.

In addition to the current temperature objective, the following goal or objective would be added:

From November 1 through April 30 or when anadromous salmonid species are engaged in spawning, egg incubation, or fry emergence, the stream temperature shall not exceed 56 °F, measured as a 7-day average of daily average stream temperatures (MWAT). If there are insufficient data to establish a 7-day average of average stream temperatures, the numeric criterion shall be applied as an instantaneous maximum.

This alternative protects the critical life stages of spawning, egg incubation, and fry emergence, but affords little protection to juvenile salmonids from high summer temperatures. It is not fully protective.

Staff Recommendations

- 1. While Alternative 2 is preferred, staff is not prepared to recommend a specific alternative within Alternative 2 at this time. Careful consideration of the timing and occurrence of life history events should frame any changes to the Region's water quality objectives. Where water temperature objectives are not achievable, management plans to reduce thermal loading should be developed.
- 2. Additionally, staff recommends adoption of the RARE beneficial uses designation for the Russian River per the recommendation for dissolved oxygen.
- 3. Staff further recommends adding the MIGR beneficial use designation to the mainstem Laguna de Santa Rosa. The Laguna is used as a migration corridor for fish migrating to and from Santa Rosa Creek and, potentially, other tributaries further upstream.

References Cited

- Armour, C. L. 1991. Guidance for evaluation and recommending temperature regimes to protect fish. U.S. Fish and Wildl. Serv., *Biol. Rep.* 90(22).
- Becker, D. C. and R. G. Genoway. 1979. Evaluation of the critical thermal maximum for determining thermal tolerance of freshwater fish. Env. Biol. Fish. 4: 245-256.
- Bell, M. C., 1986. Fisheries handbook of engineering requirements and biological criteria. U.S. Army Corps. of Engineers, Office of the Chief of Engineers, Fish Passage Development and Evaluation Program, Portland, Oregon.
- Bjornn, T. C., and D. W. Reiser. 1991. Habitat requirements of salmonids in streams. Pages 83-138 *in* W.R. Meehan, editor. Influences of forest and rangeland management on salmonid fishes and their habitats. Special Publication 19. American Fisheries Society, Bethesda, Maryland.
- Bjornn, T. C. 1978. Survival, production, and yield of trout and chinook salmon in the Lemhi River, Idaho. University of Idaho, College of Forestry, Wildlife and Range Sciences Bulletin 27, Moscow.
- Brett, J. R. 1952. Temperature tolerance in young Pacific salmon, genus *Oncorhynchus*. J. Fish. Res. Bd. Can., 9 (6): 265-323.
- Coey, Robert. California Department of Fish and Game. personal communication, March, 2000
- CDWR (California Department of Water Resources), Northern District. 1988. Water Temperature effects on chinook salmon (*Oncorhynchus tshawytscha*), with emphasis on the Sacramento River: a literature review.
- EPA (U.S. Environmental Protection Agency). 1977. Temperature criteria for freshwater fish: protocol and procedures. U.S. Environmental Protection Agency, Office of Research and Development, Environmental Research Laboratory, Duluth, MN. EPA-600/3-77-061.
- EPA (U.S. Environmental Protection Agency). 1986. Quality criteria of water 1986 (EPA Gold Book). U.S. Environmental Protection Agency, Office of Water Regulations and Standards, Criteria and Standards Division, Washington, D.C.
- Hassler, T. J. 1987. Species profiles: Life histories and environmental requirements of coastal fishes and invertebrates (Pacific Southwest), Coho Salmon. U.S. Fish and Wildl. Serv., *Biol. Rep.* 82 (11.70).
- Meehan, W. R. 1970. Some effects of shade cover on stream temperature in southeast Alaska. U.S. Forest Service Research Note PNW-15.
- Murray, C. B. and J. D. McPhail. 1988. Effect of temperature on development of five species of pacific salmon (*Oncorhynchus*) embryos and alevins. Can. J. Zool. 66: 266-273.

- Murray, C. B., Beacham, T. D., and McPhail, J. D. 1990. Influence of parental stock and incubation temperature on the early development of coho salmon (*Oncorhynchus kisutch*) in British Columbia. Can. J. Zool. 68: 347-358.
- North Coast Regional Water Quality Control Board. 1996. Water quality control plan North Coast Region.
- ODEQ (Oregon Department of Environmental Quality). 1995. 1992-1994 Water quality standards review. Standards and Assessment Section, ODEQ, Portland.
- Reiser, D. W., and T. C. Bjornn. 1979. Habitat requirements of anadromous salmonids. U.S. Dept. of Agri., Gen. Tech. Report PNW-96, Portland Oregon.
- Rich, Alice. AA Rich & Associates, personal communication, April, 2000.
- Shepherd, B. G., J. E. Hillaby, and R. J. Hutton 1986. Studies on Pacific salmon (*Oncorhynchus* spp.) in phase I of the salmonid enhancement program. Volume 1: Summary. Canadian Technical Report of Fisheries and Aquatic Sciences 1482.
- SEC (Steiner Environmental Consulting). 1996. A history of the salmonid decline in the Russian River.
- Spence, B. C., G. A. Lomnicky, R. M. Huges, and R. P. Novitzki. 1996. An ecosystem approach to salmonid conservation. TR-4501-96-6057. ManTech Environmental Research Services Corp., Corvallis, OR.
- Wilson, W. J., M. D. Kelley, and P. R., Meyer. 1987. Instream temperature modeling and fish impact assessment for a proposed large-scale Alaska hydro-electric project. Pages 183-206 *in* J. F. Craig and J. B. Kemper, eds. Regulated streams. Plenum Press, New York. 431 pp.
- USEPA, Region IX, Correspondence to SWRCB, Edward C. Anton, Acting Executive Director, re Review of the Water Quality Control Plan for the North Coast Region, May 2, 2000

OIL AND GREASE

Background

Oils and greases generally are not a part of the natural environment. Oils and greases of petroleum origin are commonly man-made and introduced as a pollutant and toxicant in natural aquatic systems. Oils of animal or vegetable origin are generally chemically non-toxic to aquatic life; however, floating sheens of such oils result in some of the deleterious effects described below. Oily substances of any kind may be harmful to fresh-water fish in the following manners (McKee et. al. 1971):

- Free oil and emulsions may coat the epithelial surfaces of the fish, adhering to the gills and interfering with respiration.
- Free oil and emulsions may coat and destroy algae and other plankton, thereby removing an important part of the food web.
- Settleable oily substances may coat the bottom, destroy benthic organisms, and interfere with spawning areas.
- Soluble and emulsified material, ingested by fish, taint the flavor of the flesh.
- Organic materials may deoxygenate the waters sufficiently to kill fish.
- Heavy coatings of free oil on the surface may interfere with the natural processes of reaeration and photosynthesis.
- Water-soluble components of oil and grease may exert a direct toxic action on fish or fish food organisms. Such toxicity may be acute or chronic.

Concentrations of oil and grease can also have negative impacts on aquatic systems, including salmonids (see Table 2). The sub-lethal effects of petroleum products have been reported at concentrations between 10 and 100 ug/L (parts per billion). Mironov (1967) reported that oil at a concentration of 10 ug/l produced deformed and inactive flatfish larvae.

Life History Requirements (LHR)

Many differences in the toxic properties of oil make it difficult to establish numerical criteria which would be applicable to all types of oil. Because of this, the U.S. Environmental Protection Agency (EPA) criteria for oil and grease for aquatic life states (U.S. EPA 1986):

- 1. The upper allowable limit of an individual petrochemical in the water column should not exceed a factor of 0.01 of the lowest continuous flow 96-hr. LC50 to several resident freshwater or marine species, each having demonstrated a high susceptibility to oils and petrochemicals. **Note:** It is impossible to establish meaningful 96-hr. LC50 values for oil and grease without specifying the individual product(s) involved (LC50, lethal concentration is a point estimate of the toxicant concentration that would be lethal to 50% of the test organisms during a specific period).
- 2. Levels of oils or petrochemicals in the sediment which cause deleterious effects to the biota should not be allowed.
- 3. Surface waters shall be virtually free from floating nonpetroleum oils of vegetable or animal origin, as well as petroleum-derived oils.

A paucity of data exists for the effects of oil and grease on fresh water salmonids of concern in the Russian River watershed. The following table details the results of studies completed on other species.

Table 1. Summary of Toxic Responses of Finfish (from Moore, et al. 1973)

Common Name	Scientific Name	Experiment Type	Substance and Reported Amount	Estimated Hydrocarbons in Solution	Duration	Response	Reference	Remarks
Atlantic Salmon	Salmo salar	Laboratory	Corexit 8666 1-10,000 mg/L complete emulsion	in Solution	7-14 days	4 day LD50 >10,000 mg/L	Sprague & Carson (1970)	Authors point out probability of sublethal-long-term effects of oil dispersant at lower conc.
	cc		1-10,000 mg/L complete emulsion) BP1100 B BP1100 Gulf agent 1009 Naphtha gas Dispersant 88 Dispersol SD BP1002 XZIT x-1-11	2-200 ppm	7-14 days	4 day LD50 1-100 mg/L		Authors believe Corexit is microbially degraded; the by- products of this process, either from Corexit or waste from microbes are toxic after 7 days building in test tank
			1-10,000 mg/L temporary emulsion Bunker C	0-1 pm	7-14 days	4 day LD50 >10,000 mg/L 7 day LD50 ~2000 mg/L		
cc	"	"	Bunker C & Corexit 8666		7-14 days	4 day LD50 7 day LD50 =100-1000 mg/L		
Flounder (winter)	Pseudo- pleuronectes americanus		Bunker C & Corexit 866		7-14 days	4 day LD50 >10,000 mg/L 7 day LD50 ~1000 mg/L		

freshwater	Mugli	"	"oil"		"many	no effect	Mironov (1970)	Emulsion more
fish	saliens		.25 ml/l		days"			toxic than film
	Sargo							
	annularis				"several			
	Creilabrus				days"			
	tenca							
Plaice	Rhombus	"	"oil"		2 days	Lethal toxicity to	"	
	maeoticus		$10^{-4} - 10^{-5} \text{ ml/l}$			eggs		
Shad	Alosa	"	Gasoline			LD50 24 48 96	Tagatz (196_)	Loss of toxicity by
	sapidissima		#2 Diesel fuel			Gas 91 91 –		evaporation
			Bunker C			#2 204 167-		
						C -2, 417, 1,952		
Mullet	Mugil	"	#2 Diesel oil	.002-2 ppm		LD50 (48 hrs.)	Texas Instruments	Safe at 4.2 ppm
	cephalus		.01 – 10%			~420 ppm (acute)	(1971)	
	Micropogon		emulsified			LD50 (Chronic)		
	undulatus					42 ppm		

Permitting and Monitoring

Some NPDES permits (5 of 18) issued by the Regional Board within the Russian River watershed contain the Basin Plan oil and grease objective. Violations of permit requirements, such as oil and grease discharge limits, are followed up and investigated by Regional Board staff.

Analysis of LHR versus Water Quality Objective

Oil and Grease Objective

The oil and grease objective contained in the *Water Quality Control Plan for the North Coast Region* (Basin Plan) is as follows:

Waters shall not contain oils, greases, waxes, or other materials in concentrations that result in a visible film or coating on the surface of the water or on objects in the water, that cause nuisance, or that otherwise adversely affect beneficial uses.

This objective appears to be appropriate when considering the major difficulties encountered in setting criteria for oil and grease. The difficulty arises because oil and grease is not comprised of definitive chemical categories, but thousands of organic compounds with varying physical, chemical, and toxicological properties. These compounds may be volatile or nonvolatile, soluble or insoluble, persistent or easily degraded.

Discussion

Field and laboratory evidence has demonstrated both acute lethal toxicity and long-term sublethal toxicity of oils to aquatic organisms. Several studies following oil spills have documented the immediate death of a wide variety of aquatic organisms, including the *Tampico Maru* wreck of 1957 in Baja, California, (Diaz-Piferrer 1962, as cited in EPA 1986), and the No.2 fuel oil spill in West Falmouth, Massachusetts, in 1969 (Hampson and Sanders, 1969, as cited in EPA 1986).

The long-term sub-lethal effects of oil pollution refer to interference with cellular and physiological processes such as feeding and reproduction and do not lead to immediate death of the fish (see Table 2). Investigations conducted over several years into the effects of the 1989 *Exxon Valdez* oil spill in Prince William Sound, Alaska, (Willette 1996) suggest that chronic damage occurred to populations of salmonids.

The results of a study performed following the *Valdez* spill in 1989 through 1993 (Bue, et. al 1998) indicate significantly elevated embryo mortality in populations of pink salmon inhabiting streams previously contaminated by oil.

The impacts on migration, growth, and survival of juvenile pink salmon were studied beginning in 1989 following the *Valdez* spill (Willette 1996). Exposure to hydrocarbons appeared to reduce the growth rate by 0.76 to 0.94% body weight/day. The observed reduction in growth rate was associated with a significantly greater frequency of cytochrome P-4501A enzyme induction. The greater frequency of cytochrome P-4501A induction in moderately oiled areas than in non-oiled and lightly oiled areas in 1989 indicates that fish in oil-contaminated habitats expended energy to metabolize and depurate hydrocarbons, leaving less energy available for somatic growth. The reduction in growth rate is attributed to oil contamination in 1989 which is

presumed to have caused a 1.7 to 2.2% reduction in survival to the adult stage among fish reared in the oiled areas. The adult pink salmon return to Prince William Sound in 1990 was thus lower than if the *Valdez* spill had not occurred.

Another *Valdez* study (Geiger et. al. 1996) estimated that approximately 28% (1.9 million) of the potential wild-stock pink salmon failed to return to the southwestern part of Prince William Sound the year following the oil spill. This was primarily due to a lack of growth in the critical near-shore life stage when they entered seawater in spring 1989 during the height of the spill.

Due to direct poisoning of pink salmon in the embryonic stage in 1989, a reduction of 60,000 adult pink salmon in 1991 and 70,000 in 1993 was observed. In both 1991 and 1992 this was 6% or less of the potential wild-stock production in the southwestern part of the Sound and less than 2% of the potential wild production in the entire sound.

Staff Recommendation

No change to the current objective. The current Basin Plan water quality objective does not allow the presence of oil and grease constituents in water, and appears to provide adequate protection. Staff effort to develop a numeric objective would be complex considering the myriad of chemicals comprising "oil and grease", and it would be difficult to enforce given the cost of monitoring alone. The California Toxics Rule promulgation will address the major toxic components of the broad oil and grease category.

References Cited

- Bue, B.G., S. Shar, J.E. Seeb. 1998. Evidence of damage to pink salmon populations inhabiting Prince William Sound, Alaska, two generations after the *Exxon Valdez* oil spill. Transactions of the American Fisheries Society Symposium 18.
- Diaz-Piferrer. 1962. The effects of an oil spill on Guanica, Puerto Rico (abstract). Ass. Isl. Mar. Labs, 4th Mtg. Curacao, 12-13.
- Geiger, H.J. 1996. A life history approach to estimating damage to Prince William Sound pink salmon caused by the *Exxon Valdez* oil spill. Transactions of the American Fisheries Society Symposium 18.
- Hampson G.R. and H.L. Sanders. 1969. Local oil spill. Oceanus 15:8.
- McKee, J.E. and H.W. Wolf. 1963. Water quality criteria. State Water Resources Control Board, Sacramento, Calif. Pub. 3-A.
- Mironov, O.G. 1970. Effects of low concentrations of petroleum and its products on the development of roe of the Black Sea flatfish. Vop. Ikhtiol. 7(3):557.

- Moore, S.F., R.L. Dwyer, and S.N. Katz. 1973. A preliminary assessment of the environmental vulnerability of Machias Bay, Maine to oil supertankers. Report No. MITSG 73-6.
- North Coast Regional Water Quality Control Board, Water quality control plan, north coast region, 1996
- U.S. Environmental Protection Agency. 1986. Quality criteria for water. Washington, D.C.
- Willette, M. 1996. Impacts of the Exxon Valdez oil spill on the migration, growth, and survival of the juvenile pink salmon in Prince William Sound. Transactions of the American Fisheries Society Symposium 18.

References Cited in Table 1

- (As cited in Moore, S.F., R.L. Dwyer, and S.N. Katz. 1973. A preliminary assessment of the environmental vulnerability of Machias Bay, Maine to oil supertankers. Report No. MITSG 73-6.)
- 1. Mironiv, O. G., 1969, "Hydrocarbon pollution of the sea and its influence on marine organisms", Helgolander Wiss. Meeresunter, 17, 335-339.
- 2. Sprague, J. B. and W. G. Carson, 1970, Toxicity tests with oil dispersants in connection with oil spill at Chedabucto Bay, Nova Scotia, Fisheries Research Board of Canada, Tech. Report No. 201.
- 3. Tagatz, M. E., 19, Reduced oxygen tolerance and toxicity of petroleum products to juvenile American shad, Ches. Sci., 2: 65.
- 4. Texas Instruments, Inc., 1971, Biological assessment of diesel spill in the vicinity of Anacortes, Washington, final report for EPA, Washington, D. C.

SEDIMENT, SETTLEABLE MATERIAL, TURBIDITY, AND SUSPENDED MATERIAL

Background

This section will address four Basin Plan objectives related to sediment: settleable material, sediment, turbidity, and suspended material. These four constituents are being grouped together because they are closely linked in their impacts on aquatic habitats, their sources within a watershed, their natural time of occurrence at elevated levels, and in how they have been addressed in the development of total maximum daily loads (TMDLs) for sediment impaired streams.

In general, excessive sedimentation contributes to the reduction and loss of habitat necessary to support cold water fish. Increased erosion can cause coarse and fine sediment to enter the stream, filling in deep pools and silting in potential spawning gravels to the detriment of salmonids. Impacts are generally to the habitat required by the Species rather than the direct physical health of the organisms.

North Coast watersheds, such as the Russian River, typically have a geology that is prone to storm-induced erosion events. As such, settleable material, sediment, turbidity, and suspended material are all part of the natural aquatic environment. These parameters are naturally elevated for periods of time during the high runoff, rainy season, and aquatic organisms have developed life history strategies around the natural timing, duration, and levels of these constituents. There is of course natural inter-annual variation in both the timing, duration, and levels of these constituents. However, land use activities can accelerate the natural process and alter the timing, duration, and amount of these constituents to levels significantly outside their natural range. This can overwhelm a stream channel's naturally ability to efficiently move the delivered sediment while still providing salmonid habitat.

The majority of what is being proposed here to address sediment related impacts is taken from previously developed North Coast TMDLs for sediment-impaired coastal streams. In development of these TMDLs, Regional Board and Environmental Protection Agency (EPA) staff have proposed to use numeric instream targets which are believed to integrate cumulative effects over annual timeframes instead of indicators which measure instantaneous conditions (e.g. turbidity). These numeric targets (goals for instream indicators) serve to address the settleable material, sediment, turbidity, and suspended material water quality objectives. The numeric targets focus on the impacts to the habitat necessary for successful migration, spawning, reproduction, and early development of salmonids caused by the delivery of coarse and find sediment to stream systems.

The approach of using instream numeric targets as surrogates for attaining the settleable material, sediment, turbidity, and suspended material objectives is the approach we propose to use for protecting the Species from sediment related impacts in the Russian River watershed. Because the Russian River is listed as impaired due to sedimentation, this approach will serve us now in beginning to protect the Species from sediment related impacts and in the future when the sediment TMDL is ultimately developed for the Russian River. When the Russian River sediment TMDL is developed, the other necessary TMDL components, namely a detailed problems statement, a source analysis, a linkage analysis, the load allocation(s), and an implementation plan, will be developed, as will a re-evaluation of the proposed numeric targets. Information on hydrology, stream type, watershed condition, and the association of aquatic life to the physical measures will also be analyzed and incorporated into the process of developing an implementation plan. In the mean time, the numeric targets we are proposing can be the basis for monitoring sediment related impacts and reducing sediment inputs to the Russian River and its tributaries. The need to continually collect data that can be used in further research and analysis is paramount to this effort.

While the general approach outlined above will likely be effective in monitoring long-term trends in the system, and will be valuable in identifying problems and establishing overall objectives for the watershed, the TMDL process will address the tasks of assessing and addressing potential short-term or chronic, site-specific conditions.

Life History Requirements (LHR)

In general, sedimentation impacts the *habitat* of the Species rather than their direct physical health. Laboratory experiments designed to assess the impact of various levels of a specific pollutant can provide reliable results regarding acute or chronic effects of a given pollutant. However, no such direct experiment can determine how much sediment can enter a stream before altering the habitat in such a way as to significantly reduce the Species sustained reproductive success. Because of this and the fact that we propose to use numeric instream targets to achieve the settleable material, sediment, turbidity, and suspended material water quality objectives, and more importantly, the proper physical habitat conditions, staff did not conduct literature reviews to determine the sediment requirements of the Species. Instead, we focus discussion on the general problem excessive sediment produces for instream salmonid habitat and how numeric instream targets can address the problems.

We recognize that chronically high levels of suspended solids and turbidity also can directly affect fish populations. The severity of the effects on fish depends on the level and duration of exposure. We will consider in the development of implementations for achieving new objectives the methodologies contained in the following documents: Newcombe and Jensen (1996) for quantitative assessment of risk and impact to fish that could be applied to site-specific activities, such as temporary dam installation or removal, instream work, or removal of vegetation that results in increased erosion; Lloyd, et al. (1987) who proposed turbidity standards for salmonid habitats in Alaska to protect against loss of primary productivity, and Barrett, et al. (1992), Bisson and Bilby (1982), and Sigler, et al. (1984) who have reported on long term effects of turbidity and suspended solids.

Water Quality Objectives

The water quality objectives for settleable material, sediment, turbidity, and suspended material contained in the *Water Quality Control Plan for the North Coast Region* are as follows:

Settleable Material:

"Waters shall not contain substances in concentrations that result in deposition of material that causes nuisance or adversely affect beneficial uses."

Sediment:

"The suspended sediment load and suspended sediment discharge rate of surface waters shall not be altered in such a manner as to cause nuisance or adversely affect beneficial uses."

Turbidity:

"Turbidity shall not be increased more than 20 percent above natural occurring background levels. Allowable zones of dilution within which higher percentages can be tolerated may be defined for specific discharges upon the issuance of discharge permits or waiver thereof."

Suspended Material:

"Waters shall not contain suspended material in concentrations that causes nuisance or adversely affect beneficial uses."

These objectives, with turbidity being a possible exception, are not specific enough to protect salmonid habitats from the cumulative effect of sediment related impacts. They also, to some degree, allow for degradation up to the point at which there begins to be a nuisance or adverse affect on beneficial uses and the Species. By the time adverse impacts are realized, it may be very difficult to mitigate the impacts and recover the Species to acceptable levels. For these reasons, we are proposing to use the approach used in developing TMDLs for sediment-impaired coastal streams, namely the use of instream indicators which address sediment related impacts to the quality and quantity of instream habitat necessary for successful migration, spawning, reproduction, and rearing of anadromous salmonids. While it may be appropriate to consider changing the turbidity objective, we are hesitant at this time to propose an actual numeric limit based on our literature review. If new data are available as we develop the Basin Plan amdendment documentation, we will reconsider proposing a different turbidity objective.

General Problem Statement

Streams in the Russian River watershed have experienced a reduction in the quality and quantity of instream habitat which is capable of supporting the cold water fishery due to sediment related impacts. Three important factors in describing the issue of sedimentation are: sediment production, sediment delivery, and sediment transport. Sediment trapping caused by large reservoirs and in-channel gravel extraction from past mining practices have caused channel incision in some portions of the river. The incision and channelization results in nearly vertical banks and erosion of these unstable banks. Other areas of the River are aggrading due to too much sediment from land use activities, river incision, and erosion of vertical banks. These geomorphic changes also effect tributaries as they adjust to changes in the mainstem Russian River. The Sonoma County Aggregate Resources Management Plan imposes restrictions on extraction to ensure that incision, or channel degradation, does not occur. A determination should be made regarding current in-channel mining in Sonoma and Mendocino Counties and its effects on channel incision.

For gravel-bed streams, such as the Russian River and its tributaries, the presence of channel structure plays a crucial role in the efficient storage, sorting, and transport of sediment through the river system. Channel structure includes boulders, armored stream banks, large woody debris, and other structural elements. For streams in the Pacific Northwest, including northern California, large woody debris has been identified as a particularly important structural element. Thus, sediment delivery and instream channel structure are integral companions in the problems (and solutions) related to sedimentation and the reduction in the quality and quantity of instream habitat.

1. <u>Instream Problem Statements</u>

A. Fine Sediment in Spawning Gravels

This statement relates to the SPAWN beneficial use and the potential for settleable material to impact spawning substrate or redds. Spawning gravels of the Russian River watershed are impacted and likely to suffer additional impacts by the delivery of fine sediment to the stream which fills the interstices of the framework particles: 1) cementing them in place and reducing their viability as spawning substrate, 2) reducing the oxygen available to fish embryos, 3) reducing gravel permeability and intragravel water velocities which directly affect the delivery of nutrients to and waste material from the interior of the redd (salmon nest), and 4) impairing the ability of fry (young salmon) to emerge as free-swimming fish.

Gravel requirements of salmonids differ with life stage and therefore, a single statistic cannot fully or accurately represent gravel size relevant to the functions of redd construction, embryo incubation, and fry emergence (Kondolf 2000). The timing of sediment transport in the channel is critical to spawning success. Knowledge of natural sediment transport and life history requirements during any point in time is necessary to plan oversight of anthropogenic sources of sediment. As updated and state-of-the-art assessment approaches are developed, we will move closer towards a comprehensive understanding of sediment dynamics relating to the various life history stages of the Species.

B. Channel Aggradation/Degradation

This statement relates to the SPAWN and COLD beneficial uses and the potential for sediment and settleable material to impact spawning substrate and habitat. Stream channels in the Russian River watershed are impacted by the delivery of fine and coarse sediment to the stream which causes aggradation, the burial of large woody debris and other structural elements, difficulties in adult migration past large depositions in low flows, a loss of the stream's ability to effectively sort gravel, and a potential reduction in the dominant particle sizes. Likewise, channel down-cutting impacts habitat and streambed gravel structure.

C. Lack of suitable pools for Rearing Habitat

This statement relates to the SPAWN and COLD beneficial uses and the potential for sediment and settleable material to impact rearing habitat. Pools in the Russian River watershed potentially suitable as rearing habitat are impacted by the delivery of fine and coarse sediment to the stream which: 1) reduces the volume of available rearing habitat by filling in pools and burying pool-forming structural elements such as large woody debris, 2) reduces pool depth and therefore the cool water refuge associated with temperature stratification, 3) reduces the availability of fish cover as a result of decreased depths and the burial of large woody debris and other structural elements, and 4) causes loss of surface flow as pools are filled in resulting in less available habitat and protection from predators. Due to its size, geology, and hydrology, the variability in the Russian River watershed may make some numeric instream targets difficult to implement, particularly for pool depth. Site-specific conditions may affect whether a pool of depth greater than one meter provides better fish habitat, for instance.

D. Stream Channel Instability

This statement relates to the COLD and EST beneficial uses and the potential for sediment to impact stream channel stability and habitat niches. Increased sediment delivery to the Russian River watershed impacts stream channel stability by causing: 1) aggradation, stream channel widening, greater flood potential, and greater stream bank erosion, and 2) the burial of channel structural elements such as large woody debris with consequent sediment transport changes.

E. Physical Barriers to Migration

This statement relates to the MIGR beneficial use and the potential for barriers to prevent the migration of salmonids. (Natural barriers, such as bedrock falls, are not addressed here since they were not created by land management activities and hence are not controllable.) The migration of anadromous fish in the Russian River watershed from the ocean, within the watershed, and back to the ocean is impacted by the presence of migration barriers. These include, but are not limited to, shallow or dewatered stream segments due to aggradation (rising stream bed elevation from excessive sediment inputs) or degradation (loss of streambed elevation from excessive sediment withdrawal or sediment barriers) which may be in combination with water diversions, summer impoundments

lacking functional fish ladders, plugged or hanging culverts, poorly constructed stream crossings, and water conveyance structures which prohibit passage by being too long, having high winter velocities, or shallow summer depths. Site-specific conditions are important here as well, restricting passage of small fish to and among rearing habitats during low summer flows and high water temperatures.

2. <u>Upslope Problem Statements</u>

A. Improperly Designed or Maintained Roads

This statement relates to the COLD and SPAWN beneficial uses and the potential for sediment and settleable matter to impact stream channel stability and habitat niches. Improperly designed and maintained roads can cause: 1) increased surface erosion and fine sediment production and delivery, 2) an increased potential for stream diversions (stream channel capture), rill and gully erosion, and road related catastrophic failures, including landslides and crossing failures with significant increases in coarse and fine sediment production and delivery, as well as cumulative impacts well downstream and downslope from the road, and, 3) increased stream discharge above the natural flow regime by altering flow patterns with culverts and ditches which ultimately may increase velocity and erosion.

B. Sediment from Unstable Areas

This statement relates to the COLD beneficial use and the potential for sediment and settleable matter to impact stream channel stability and habitat niches. Unstable areas created from construction activities, agricultural operations in streamside areas, and timber harvest operations on unstable slopes (e.g., inner gorges, headwall swales, active or potentially active landslides, or steep slopes) in the Russian River watershed can cause an increase in the delivery of fine and coarse sediment.

C. Removal of Riparian Trees and Loss of Large Woody Debris

This statement relates to the COLD beneficial use and the potential for sediment and settleable matter to impact stream channel stability and habitat niches. The removal of vegetation from the riparian zones of the Russian River watershed can cause: 1) a loss of stream bank stability and increased stream bank erosion, 2) a loss of sediment filtering capacity and increases in sediment delivery, and 3) a reduction in the potential for large woody debris recruitment to the stream and in the stream's sediment transport dynamics.

Numeric Targets

The numeric targets developed for North Coast sediment TMDLs, and those proposed in this analysis for the Russian River Watershed, are intended to interpret the narrative water quality standards adopted in the Basin Plan. Except for the existing turbidity standard which we propose to retain, the numeric targets would not be directly enforceable. Rather, they are tools which assist in analyzing and depicting the extent of the current problem, which is how we propose to use the existing turbidity standard. The numeric targets and turbidity standard will serve as monitoring tools which will assist in evaluating whether the sediment load reductions are being attained and whether these load reductions are effective in bringing about needed improvements in aquatic habitat quality. In addition, these targets will help to develop a water quality process for sediment control at the Regional Board that can be referenced in water rights permits similar to waste discharge requirements for point sources.

Instream numeric targets, as included in this analysis, represent the optimal stream habitat conditions for salmonid reproductive success. They were chosen after reviewing the sediment–related TMDLs developed for other North Coast streams and noting numeric targets common to most TMDLs. Staff did not conduct an extensive assessment of current sediment conditions within the watershed as is done in

development of a TMDL, but relied on the work of others in developing numeric targets in conjunction with sediment TMDLs for North Coast streams. The numeric targets are based on scientific literature and best professional judgment. The instream targets provide a vital set of measures of whether, in the long run, beneficial uses impacted by sedimentation are recovering. When these targets are met, the water quality objectives should also be met.

The indicators for which we are proposing instream numeric targets include percent fines <0.85 mm, percent fines <6.5 mm, width-to-depth ratio in tributary streams, percent riffles, pool depth, and barriers to migration. We are also proposing to use the current Basin Plan turbidity standard as a tool for assessing potential problems and tracking trends. We do not propose a target for pool sediment or "V*" due to the controversy and question of its applicability in this watershed. It will be considered again if data are developed that shed more light on its utility in this setting. Table 1 summarizes the proposed numeric targets.

Table 1. Instream Numeric Targets for the Russian River Watershed, based on ten-year rolling averages

Parameter (Instream Indicators)	Numeric Target
Percent fines <0.85 mm in gravels in fish-	<14%
bearing ¹⁾ streams	
Percent fines <6.5 mm in fish-bearing stream	<30%
% of Stream Length in Riffles ²⁾	<30% of stream reaches in riffles (reach gradient <2%)
Pool Depth	low flow pool depth is >1.5 meters (>4.9 feet) for the
(dependent to some degree on channel type)	mainstem of the Russian River;
	>1 meter (>3.3 feet) for third and fourth order
	tributaries;
	>0.5 meter (>1.6 feet) for first and second order
	tributaries.
Turbidity	Turbidity shall not be increased more than 20 percent
	above natural occurring background levels. Allowable
	zones of dilution within which higher percentages can
	be tolerated may be defined for specific discharges
	upon the issuance of discharge permits or waiver
	thereof.
Migrational Barriers	Zero, with improving trend.

- 1) Fish bearing streams: Fish present seasonally or year-round, or having fish habitat capable of supporting fish.
- 2) Riffle low gradient (<2%): shallow stream channel areas with swiftly flowing turbulent water with some partially exposed substrate. Gradient<4%, substrate is usually cobble dominated. The gradient is the general slope, or rate of change in vertical elevation per unit of horizontal distance, of the water surface of a flowing stream; or the rate of change of any characteristic per unit of length

Pool depth targets for the mainstem and for tributaries to the Russian River have been separated to reflect the differences in stream sizes and related differences in desirable pool characteristics. In addition, the stream riffle target is being set only for the lower gradient parts of the Russian River watershed to reflect the fact that pool riffle structure may be substantially different in higher gradient streams. Scientific literature suggests that these indicators are the most easily linked to fish habitat conditions which support salmonids and can assist in evaluating long term impacts of upslope activities and erosion reduction efforts (Knopp, 1993, Chapman, 1988, Peterson, et.al. 1992, NMFS, 1997).

Some of the selected indicators and target values are sensitive to variations in conditions in different areas of the watershed, which are influenced by differences in geology and stream morphology. Insufficient information was available to reliably stratify the targets based on geologic settings. It may be desirable to use more dynamic indicators which set erosion reduction and habitat improvement goals as a function of the factors that determine year-to-year variations in sediment loading and stream responses. Ideally, we could include indicators which directly account for variations in precipitation and resultant runoff and flows. Use of this type of indicator would enable analysts to distinguish changes in erosion and instream effects associated with land management actions from changes attributable to differences in runoff intensity. This approach could make it easier to evaluate the effectiveness of the targets based on limited data.

Because such indicators could not be identified for this analysis, most of the numeric targets are proposed as ten-year rolling averages. This approach recognizes variability and helps ensure that conclusions concerning watershed responses to erosion control actions are not drawn prematurely. The drawback of this approach is that we must wait several years before we will be able to complete this critical evaluation of the effectiveness.

1. Percent Fines < 0.85 mm

Once the eggs are laid and fertilized, the spawners cover the redds with material from upstream, including clean gravels and cobbles. The interstitial spaces between the particles allow for water to flow into the interior cavity where dissolved oxygen, needed by the growing embryos, is replenished. Similarly, the interstitial spaces allow water to flow out of the interior cavity carrying away metabolic wastes. However, fine particles either delivered to the stream or mobilized by storm flow can intrude into those interstitial spaces, reducing gravel permeability which results in reduced water velocity through the gravel (McBain & Trush 1999). This blocks the flow of oxygen into the redd and the metabolic wastes out of it. The reduced permeability into and out of the redd results in a reduction in the rate of embryo survival.

Numeric Target

The numeric target for fines <.85mm for the Russian River is less than or equal to 14%. The target should be monitored at stream reaches around existing monumented cross sections to be selected during the design of the monitoring plan. The target is selected as the midpoint between the percentages of fines reported in unmanaged streams in the Peterson (1992) and Burns (1970) studies. The target takes into account that the 11% fines <0.85 mm which was observed in unmanaged streams in the Pacific Northwest (Peterson et al., 1992) is probably lower than would be expected in California. On the other hand, the 17% fines <0.85 mm which was seen in unmanaged California streams beginning in 1967 (Burns, 1970) is probably too high given the tremendous sediment loads which were discharged to streams as a result of the 1964 storms. In addition, Tappel and Bjorn (1983) predicted that 14% fines <0.85 mm in combination with about 30% fines <9.5mm would provide an average of 50% survival to emergence for steelhead and an average of 70% survival to emergence for chinook salmon. These appear to be acceptable rates of survival to emergence. The literature sources reviewed in setting the target generally support the 14% target level as reasonably protective.

2. Percent fines < 6.5 mm

After 4 to 6 weeks, the embryos are ready to emerge from the gravel as fry (young swimming fish). The presence of fine sediment in the gravel interstices can impede fry emergence. However, the size

of fine particles likely to fill the interstices of redds sufficient to block passage of fry are larger than those likely to suffocate embryos. That is, particles ranging from 0.85 mm to 9.5 mm are capable of blocking fry emergence, depending on the sizes and angularity of the framework particles, while still allowing sufficient water flow through the gravels to support embryo development. Besides a correlation between percent fines and the rate of survival to emergence, there is also a correlation between percent fines and the length of incubation; i.e., the amount of time it takes for the fry to emerge from the egg. Percent fines is also inversely related to the size of emerging fry (Chapman, 1988). Each of these factors impact the ultimate survivability of the embryos and fry.

Numeric Target

The numeric target for fines <6.5 mm is less than or equal to 25% for the Russian River watershed. The target should be monitored at stream reaches around existing monumented cross sections to be identified during the design of a monitoring program. The numeric target was selected based on a review of literature which evaluated the relationship between fines <6.5mm and survival to emergence rates for salmonids. Research results concerning the relationship between salmonid survival to emergence and levels of fines <6.5mm are relatively consistent. Tappel and Bjorn (1983) predicted that 30% fines <9.5mm in combination with 14% fines < 0.85mm would provide an average of 50% survival to emergence for steelhead. The same study predicted that 32% fines < 9.5mm in combination with 14% fines < 0.85mm would provide an average of 70% survival to emergence for chinook salmon. Both steelhead and chinook are expected to have greater emergence success than coho salmon when redds are sedimented. McCuddin (1977) found that the ability of chinook salmon and steelhead trout to emerge from the substrate decreased sharply when sediment less than 6.4mm in diameter comprised more than 20-25% of the substrate. Kondolf (unpublished data), evaluating data from other studies, concluded that if one chooses a 50% survival to emergence rate, the data indicate that fines defined either as <3.35 or <6.5 mm should not comprise more than 30% of substrate composition. Finally, Chapman (1988) reported data from several other studies concerning fine sediment levels in unlogged Oregon watersheds which varied from 27-55%. The 30% target rate appears consistent with the research findings concerning acceptable survival to emergence rates and the levels of fines found in unlogged watersheds.

3. Percent Riffles

Juvenile coho require pools for both summer and overwintering rearing. In the summer, pools provide cool, quiet habitat where coho feed and hide from predators. During the winter, off-channel pools provide habitat in which coho and steelhead both can get out of flood flows to avoid being swept downriver and out to sea. Steelhead prefer riffles for rearing during their first summer, but make more regular summer uses of pool habitat as they grow in size. Pool volumes are reduced either when a stream's hydrologic power is reduced (e.g., by increased sediment loading) or by the reduction of pool-forming elements. The number of pool-forming elements can be reduced by modification of the channel morphology (e.g., burial), physical removal (e.g., log jam removal), reduction in supply (e.g., logging of near stream trees), or a combination of all three causes. Although vital to north coast streams, excessive riffle habitat indicates that deep water habitat is deficient as well.

Numeric Target

The target for percent riffles is no more than 30% riffles, by length for river and creek reaches less than 2% in gradient. This target is based on professional judgment and communication with staff developing TMDLs for north coast rivers with different habitat qualities. The 25-30% level is believed to be consistent with the riffle patterns found in well-functioning north coast streams.

This target only applies in the lower gradient sections of the watershed because percent riffles may exceed the target level in steeper streams which support excellent habitat. A single number for the entire Russian River may be overly restrictive. In the long run, it may prove more effective to measure pool quality and distribution based on statistical analysis of longitudinal profile data collected at monumented reaches. This monitoring method has promise in providing a more discriminating indicator of channel roughness and variability which can be adjusted (normalized) to account for and allow comparisons between streams of different sizes.

4. Pool Depth

Salmonids rely on deep, cool pools during the rearing stage for protection from predators and as refuges from high temperature water. Pool depth is partly a function of stream disturbance (and associated channel changes), geology, watershed conditions, topography, watershed size, flow, and pool-forming elements such as LWD and bedrock. Pools in larger streams tend to be deeper, on average, than pools in smaller streams (assuming other factors are equal). Flosi et al. (1998) concluded from the Department of Fish and Game's habitat typing data that better California coastal coho streams (stream order 3 or 4) have pools with depths of at least 3 feet. Better 1st and 2nd order streams have pool depths >18" (B. Coey 2000).

Numeric Target

The numeric target for low flow pool depth for salmonid rearing is >1.5 meters (>4.9 feet) for the mainstem of the Russian River, >1 meter (>3.3 feet) for third and fourth order tributaries to the Russian River, and >0.5 meters (>1.6 feet) for 1st and 2nd order tributaries. This target is based principally on the results reported by Flosi et al. (1998). While there is some evidence that chinook salmon prefer deeper pools than coho, the targets are consistent with the "species habitat needs matrix" developed by an interagency group in connection with resource management discussions with Pacific Lumber Company (NMFS, 1997). Because of the influence of summer impoundments on the mainstem, the numeric targets apply to those areas outside the influence of summer impoundments.

Ideally, the targets for pool depth should be geomorphologically based as well as fish habitat based. Some stream reaches may readily support deep pools, and therefore will have a high potential to support salmonid fishes. Other stream reaches, depending on the soil type or underlying geology and surrounding plant community, may not support deep pools. The mainstem Russian in Sonoma County may have had pools well in excess of 1.5 meters while the lower Russian may have had pools with a depth of 3 meters or more. As data are collected it should serve to adjust targets as appropriate to incorporate a more geomorphic approach.

5. Turbidity

Turbidity can be caused by phytoplankton, inorganic sediment and organic material suspended during high flows. High turbidity can adversely impact fish at nearly every life stage. Although there is usually a relationship between turbidity and sediment, generally, deposited sediments have a greater impact on fish than do suspended sediments, with spawning and incubation stages most directly affected. Particulate material associated with high turbidity can effect respiratory structures (e.g., fish gills) through physical abrasion and mechanical disruption. Sediment can cover intergravel spaces which fish use for shelter and reduce the diversity of aquatic insects and other aquatic invertebrates by reducing interstices in the substrate.

Application of the Basin Plan turbidity standard is sometimes problematic. One of the biggest problems is defining background conditions. Most watersheds are affected to some degree by recent land use activities, thus making a determination of background conditions somewhat arbitrary. The original use of the turbidity standard was as a comparison of conditions above and below a specific discharge. Background was simply determined to be the above discharge conditions. Nonpoint source impacts that emanate from diffuse watershed-wide activities make a simple upstream-downstream comparison nearly impossible. We therefore propose to use the turbidity numeric target as a tool for assessing potential problem areas and for tracking trends in degradation or improvement of sediment related conditions.

As more data are developed and presented in the literature, we will review the appropriateness of developing a different numeric objective for turbidity that relates to impacts to the Species.

Numeric Target

Turbidity shall not be increased more than 20 percent above natural occurring background levels. Allowable zones of dilution within which higher percentages can be tolerated may be defined for specific discharges upon the issuance of discharge permits or waiver thereof. The proposed numeric target for turbidity is a reiteration of the Basin Plan water quality objective for turbidity.

6. <u>Migration Barriers</u> The migration of adult salmon and trout upstream requires that there be no impassable barriers to their passage from the ocean to their spawning streams. Similarly, once the fry emerge from the gravel, there must be no barrier to the passage of these small fish from the spawning reaches to and among rearing habitats, particularly during the summer when flows may be low and temperatures warm. And finally, once the juveniles are ready to return to the ocean, there must be no barrier to their passage from their rearing reaches to the estuary and out to the ocean.

Numeric Target

The numeric target for human-caused migrational barriers is zero (0), with the goal being an improving trend. (Natural barriers, such as bedrock falls, are not addressed here since they were not created by land management activities and hence are not deemed controllable.)

Conclusion

The numeric targets are intended to interpret and apply the narrative water quality objectives. They were developed to support a goal of optimal salmonid success which is a conservative approach. A variety of instream indicators were selected because no single indicator provides a truly effective, discriminating measure of the relationship between sediment loading and instream sediment impacts. The instream numeric targets are expressed as ten-year rolling average values to account for interannual variability.

It is not intended that numeric targets for the Russian River Watershed be derived wholly from existing TMDLs in other watersheds in the North Coast region. Future monitoring and analysis will provide additional information concerning these indicators and their specificity for the Russian River watershed especially during development of a sediment TMDL for the Russian River. Cross section and thalweg measurements should prove effective in the future as indicators of channel stability and change over time. Monitoring and assessment protocols which are being developed and refined to analyze the substrate composition and quality of instream habitat conditions will give us greater resolution in fine-tuning numeric targets. These indicators and targets can be revisited and revised if necessary to provide the most discriminating set of indicators possible. The Regional Water Board will consider inclusion of indicators based on these and other new monitoring approaches as they become available in the future.

Permitting and Monitoring

With the exception of turbidity which is in most permits, none of the current Waste Discharge Requirement permits issued by the Regional Board within the Russian River watershed contain the above numeric instream targets. Likewise, there are no current requirements to monitor the proposed numeric targets.

Currently, 14 of 18 dischargers' permits contain standards and are monitored for suspended solids, eleven of 18 dischargers' permits contain standards and are monitored for settleable solids, and seventeen of 18 dischargers' permits contain standards and are monitored for turbidity. Those sources, however are not of an erosional or geologic sediment.

Analysis of LHR versus Water Quality Objective

Staff has not analyzed the Species LHR for settleable material, sediment, turbidity, or suspended material, per se. Rather, we are proposing to use numeric instream targets to improve instream salmonid habitat quality and quantity from sediment related impacts and meet associated water quality objectives.

Discussion of Alternatives

Alternative 1: Maintain the current Basin Plan water quality objectives for settleable material,

sediment, turbidity, and suspended material with no other considerations for addressing

sediment related impacts.

The advantage to this approach is that it uses existing objectives with little impact to staff resources and time. Disadvantages include the likelihood that the current standards are inadequate in protecting anadromous fish from cumulative sediment related impacts and that impacts up to the point of causing a nuisance or adversely affecting beneficial uses is allowed.

Alternative 2: Adopt the proposed instream numeric targets as goals for addressing sediment related impacts and meeting the settleable material, sediment, and suspended material and retain the existing Basin Plan water quality objective for turbidity.

The advantage to this approach is that the numeric targets (goals for instream indicators) focus on the impacts to the habitat necessary for successful migration, spawning, reproduction, and early development of salmonids caused by the delivery of coarse and find sediment to stream systems. Hence, when the targets are met, there should be instream habitat conditions that support sustainable populations of listed anadromous fish. Also, in meeting the numeric targets, the settleable material, sediment, turbidity, and suspended material Basin Plan objectives also should be achieved. Finally, adopting the proposed numeric targets sets a base for developing the required sediment TMDL for the Russian River. A disadvantage might include the need to train people for monitoring the proposed instream indicators.

Staff Recommendation

Staff recommends Alternative 2 with flexibility to modify the targets for local conditions as data become available.

Staff believes the translation of the narrative objectives for sediment and sedimentation are necessary to more full define objectives along life history requirements. While the proposed targets are from the

literature, we recognize the opportunity to amend the targets as data are collected to define local or site-specific conditions. For that reason, we recommend that the targets be considered non-enforceable goals. Regarding implementation of controls to meet goals, the Basin Plan amendment process must consider other factors, such as economics and reasonableness.

Also, the Russian River is 303(d) listed for sediment meaning that no new discharges that contribute to the impairment are permitted without offsetting reductions in loading from another source. This means that all new permitted sources of sediment may harm beneficial uses, no matter how small the contribution to the waterway. There is some confusion regarding the application of this regulation to non-permitted and/or nonpoint source discharges. These goals may serve as preliminary targets for the development of TMDLs, with final targets based on compliance with Water Code sections 13241 and 13242.

References Cited

- Barrett, J. C., G. D. Grossman, and J. Rosenfeld. 1992. Turbidity-induced changes in reactive distance of rainbow trout. Transactions of the American Fisheries Society 121:437-443.
- Bisson, P. A. and R. E. Bilby. 1982. Avoidance of suspended sediment by juvenile coho salmon. North American Journal of Fisheries Management 4:371-374.
- Burns, J.W. 1970. Spawning bed sedimentation studies in north California streams. Pages 253-279 *in* California Fish and Game 56(4).
- Chapman, D. W. 1988. Critical review of variables used to define effects of fines in reds of large salmonids. In: Transactions of the American Fisheries Society 117. Pages 1-25.
- Coey, Robert. California Department of Fish and Game, personal communication.
- Cox, William. California Department of Fish and Game, personal communication.
- Flosi, G. et al. 1998. California salmonid stream habitat restoration manual. Inland Fisheries Division, California Department of Fish and Game, The Resources Agency.
- Hagans, D. K., W. E. Weaver and M. A. Madej. 1986. Long-term on-site and off-site effects of logging and erosion in the Redwood Creek watershed, northern California. In: Papers presented at Amer. Geophys. Union meeting on cumulative effects (9-13 Dec. 1985, San Francisco, Ca.). Tech. Bull. 490, pp. 38-66, National Council of the Paper Industry (NCASI), New York, New York.
- Hagans, D.K. and W.E. Weaver. 1987. Magnitude, cause and watershed response to fluvial erosion, Redwood Creek watershed, northern California. Erosion and Sedimentation in the Pacific Rim (Proceedings of the Corvallis Symposium, August 1987).
- Keller, E. A., and W. N. Melhorn. 1995. Rhythmic spacing and origin of pools and riffles. In: Geological Society of America Bulletin, v. 89. Doc. no. 80509. Pages 723-730

- Kelsey, H., Madej, M.A., et. al. 1981. Sediment sources and sediment transport in the Redwood Creek watershed: A progress report, National Park Service, Redwood National and State Parks, Arcata, California.
- Knopp, C. 1993. Testing indices for cold water fish habitat. Final Report for the North Coast Regional Water Quality Control Board.
- Kondolf, G. Mathias. 2000. <u>Assessing salmonid spawning gravel quality</u>. <u>Transactions of the American Fisheries Society 129:262-281, 2000.</u>
- Kveton, K.J., et al. (date) Comparison of slope treatments for reducing surface erosion of disturbed sites at Redwood National and State Parks. (cite).
- Lisle, T. E. and M.A. Madej. 1992. Spatial variation in armoring in a channel with high sediment supply. Dynamics of gravel bed rivers. John Wiley and Sons Ltd., 1992.
- Lloyd, D. S. 1987. Turbidity as a water quality standard for salmonid habitats in Alaska. North American Journal of Fisheries Management 4:371-374.
- Lloyd, D. S., J. P. Koenings, and J. D. LaPerriere. 1987. Effects of turbidity in fresh waters of Alaska. North American Journal of Fisheries Management 7:18-33.
- McBain and Trush, 1999. Spawning gravel composition and permeability within the Garcia River watershed, CA. Report prepared for Mendocino County Resource Conservation Distric, Ukiah, CA., December 10, 1999.
- Madej, Mary Ann and Vicki Ozaki. 1996. Channel response to sediment wave propagation and movement, Redwood Creek, California USA. Earth Surface Processes and Landforms, Vol. 21, 911-927 (1996).
- National Marine Fisheries Service. 1997. Aquatic properly functioning condition matrix. NMFS, Southwest Region, March 20, 1997.
- Newcombe, C.P., and J.O.T. Jensen. 1996. Channel suspended sediment and fisheries: a synthesis for quantitative assessment of risk and impact. North American Journal of Fisheries Management. 16(4): 693-727.
- North Coast Regional Water Quality Control Board. 1996. Water quality control plan North Coast Region.
- Peterson, N.P., A. Hendry, and T.P. Quinn. 1992. Assessment of cumulative effects on salmonid habitat; some suggested parameters and targets conditions. Timber, Fish and Wildlife. TFW-F3-92-001.
- Pitlick, John. 1982. Sediment routing in tributaries of Redwood Creek watershed, Northwestern California, Redwood National and State Parks, Arcata, California.
- Redwood National and State Parks. March 1997. Draft Redwood Creek watershed analysis.

- Regional Water Quality Control Board. 1996. Water quality control plan for the North Coast region, Santa Rosa, CA.
- Reid, L.M. and T. Dunne. 1996. Rapid evaluation of sediment budgets. CATENA VERLAG GMBH, 35447 Reiskirchen, Germany.
- Rosgen, D. 1996. Applied river morphology, wildland hydrology, Pagosa Springs, Colorado.
- Sigler, J. W., T. C. Bjornn, and F. H. Everest. 1984. Effects of chronic turbidity on density and growth of steelheads and coho salmon. Transactions of the American Fisheries Society 113:142-150.
- U.S. Environmental Protection Agency. 1991. Guidance for water quality-based decisions: The TMDL Process, EPA 440/4-91-001.
- Weaver W. E. and D. K. Hagans. 1994. Handbook for Forest and Ranch Roads: A guide for planning, designing, constructing, reconstructing, maintaining and closing wildland roads. Prepared for the Mendocino County Resource Conservation District, Ukiah, CA in cooperation with the California Department of Forestry and Fire Protection and the USDA Soil Conservation Service. 149 pages + appendices.
- Young, Michael K., W.A. Hubert, and T.A. Wesche. 1991. Selection of measures of substrate composition to estimate survival to emergence of salmonids and to detect changes in stream substrates. North American Journal of Fisheries Management 11:339-346, 1991.

ALUMINUM

Background

Aluminum is the third most abundant element in the earth's crust, the first two being oxygen and silicon. Widely distributed throughout rocks and soils, it is found in silicate rocks such as feldspars, in gibbsite, alunite, and in various minerals contained in clays. Weathering and erosion processes of these minerals cause the natural input of aluminum into surface waters (Faust 1981).

Anthropogenic sources include building material in the automotive industries, for power transmission, as an alloying element with magnesium, manganese, silicon, and zinc, in special paints, in packaging materials, and as a flocculating agent in the purification of water and sewage.

The complexity of aluminum in water presented challenges in developing water quality criteria for freshwater aquatic organisms because:

- 1. Aluminum is amphoteric, more soluble in acidic solutions and in basic solutions than in circumneutral solutions.
- 2. Aluminum forms soluble complexes with ions such as chloride, fluoride, nitrate, phosphate, and sulfate.
- 3. Aluminum can form strong complexes with fulvic and humic acids.
- 4. Aluminum ions can be connected by hydroxide ions to form soluble and insoluble polymers.
- 5. In some conditions, solutions of aluminum in water approach chemical equilibrium somewhat slowly.

USEPA's Aluminum Criteria for Protection of Aquatic Life

Aluminum criteria were developed by USEPA (1988), which address the toxicity of aluminum to freshwater organisms in waters where the pH is between 6.5 and 9.0. The data used to derive the criteria are presented below in tabular form. Data references can be found in USEPA (1988).

Acute Toxicity of Aluminum to Freshwater Aquatic Animals

Species	Method *	Chemical	Hardness (mg/L as CaC03)	pН	LC50 or EC50** Al (ng /L)	Species Mean Acute Value Al (ng /L)
Chinook Salmon	S, M	Sodium	28.0	7.0	>40,000	>40,000
(juvenile) Oncorhynchus tshawytscha	5, WI	aluminate	28.0	7.0	>40,000	>40,000
Rainbow trout, (juvenile) Salmo gairdneri	S, M	Aluminum chloride	47.4	7.46	8,600	-
Rainbow trout, (juvenile) Salmo gairdneri	S, M	Aluminum chloride	47.4	6.59	7,400	-

Species	Method*	Chemical	Hardness (mg/L as CaC03)	pН	LC50 or EC50** (ng/L)***	Species Mean Acute Value (ng/L)***
Rainbow trout, (juvenile)	S, M	Aluminum	47.4	7.31	14,600	-
Salmo gairdneri		chloride				
Rainbow trout, (juvenile)	S, M	Aluminum	47.4	8.17	>24,700	10,390
Salmo gairdneri		chloride				
Brook trout (juvenile)	F, M	Aluminum	-	6.5	3,600	3,600
Salvelinus fontinalis		sulfate				
Fathead minnow (adult),	S, U	Aluminum	-	7.6	>18,900	-
Pimephales promelas		sulfate				
Fathead minnow	S, M	Aluminum	47.4	7.61	>48,200	-
(juvenile),		chloride				
Pimephales promelas						
Fathead minnow	S, M	Aluminum	47.4	8.05	>49,200	-
(juvenile),		chloride				
Pimephales promelas						
Fathead minnow	F, M	Aluminum	220	7.34	35,000	35,000
(juvenile),		sulfate				
Pimephales promelas						

S = static; F = flow-through; M = measured

** <u>EC50 (Effect Concentration)</u> is a point estimate of the toxicant concentration that would cause an observable adverse effect (such as death, immobilization, or serious incapacitation) in 50% of the test organisms

<u>LC50 (Lethal Concentration)</u> is a point estimate of the toxicant concentration that would be lethal to 50% of the test organisms during a specific period

Chronic Toxicity of Aluminum to Freshwater Aquatic Animals

Species	Test	Chemical	Hardnes s (mg/L as CaC03)	pН	Chronic Limits Al (ng/L)	Chronic Value Al (ng/L)
Fathead minnow, Pimephales promelas	ELS*	Aluminum sulfate	220	7.24 - 8.15	2,300 - 4,700	3,288

ELS = early life-stage

Acute-Chronic Ratio

Species	Hardness (mg/L as	pН	Acute Value Al (ng/L)	Chronic Value	Ratio
	CaC03)		\ 0 /	Al (ng/L)	
Fathead minnow,	220	7.24 -	35,000	3,288	10.64
Pimephales promelas		8.15			

Other Data on the Effects of Aluminum on Freshwater Aquatic Organisms

Species	Chemical	Hardness * (mg/L as CaC03)	рН	Duration	Effect	Concentration Al (ng/L)
Rainbow trout	Aluminum	46.8	8.02	32 days	50% dead	5,230
(fingerling)	chloride	28.3	8.48	7.5 days	50% dead	5,140
Salmo gairdneri		28.3	8.99	3 days	50% dead	5,200
		56.6	6.64	44 days	50% dead	513
		56.6	6.80	39 days	50% dead	5,140
Rainbow trout	Aluminum	-	7.0-	Fertilizatio	No reduced	5,200
(embryo)	chloride		9.0	n to hatch	fertility	
Salmo gairdneri						
Rainbow trout	Aluminum	104	7.4	28 days	EC50** (death	560
(embryo, larva)	chloride	(92-110)			& deformity)	
Salmo gairdneri						
Rainbow trout	Aluminum	25	7.0	10 days	0% dead	200,000
(juvenile)	sulfate		8.0	96 hr	40% dead	50,000
Salmo gairdneri			8.5	42 hr	100% dead	50,000
			9.0	42 hr	100% dead	50,000
Rainbow trout	Aluminum	14.3	6.5	8 days	No effect	1,000
(embryo, larva)	sulfate		7.2		No effect	1,000
Salmo gairdneri						
Rainbow trout	Aluminum	14.3	6.5	8 days	14.2% dead	1,000
Salmo gairdneri	sulfate		7.2	-	21.6% dead	1,000
Rainbow trout	Aluminum	-	6.5	11 days	Increased	75
Salmo gairdneri	sulfate			•	ventilation rate	
Brook trout	Aluminum	13	7.2	To 30 days	Reduced some	242
(eyed embryo)	sulfate			post-hatch	behaviors	
Salvelinus				•		
fontinalis						
Brook trout (37	Aluminum	14	7.3	30 days	Reduced some	242
days)	sulfate				behaviors	
Salvelinus						
fontinalis						

Brook trout	Aluminum	<1	7.8	To hatch	Did not	283
(eyed embryo)	sulfate				decrease %	
Salvelinus					hatch	
<u>fontinalis</u>						
Brook trout	Aluminum	<1	7.8	60 days	Reduced	283
(larva)	sulfate				growth & some	
<u>Salvelinus</u>					behaviors	
<u>fontinalis</u>						
Brook trout	Aluminum	12.3	6.5-	60 days	48% dead	Cleveland et al.
(embryo, larva)	sulfate		6.6	-	3% dead	Manuscript
Salvelinus					24% reduction	
<u>fontinalis</u>					in weight	
					4 % reduction	
					in weight	

- * The freshwater criterion for this metal is expressed as a function of hardness (mg/L) in the water column. The value given here corresponds to a hardness of 100 mg/L.
- ** EC50 is a point estimate of the toxicant concentration that would cause an observable adverse effect (such as death, immobilization, or serious incapacitation) in 50% of the test organisms

EPA's aquatic life criterion is, "an estimate of the highest concentration of a substance in water which does not present a significant risk to the aquatic organisms." (USEPA 1985). The following represents the current USEPA national recommended freshwater quality criteria for aluminum, a non priority pollutant, in water at pH 6.5 - 9.0. (USEPA 1998). This pH range of 6.5 to 9.0 was used as it appears to adequately protect freshwater fishes and bottom-dwelling invertebrate fish food organisms from effects of the hydrogen ion. The criterion is expressed in terms of total recoverable metal in the water column.

750 ng/L Al (Criteria Maximum Concentration - short-term concentration acute limit)

87 **mg/L Al** (Criteria Continuous Concentration - a four-day average concentration chronic limit).

The above criteria are unchanged from USEPA national criteria of 1988 which was based on the water quality data for aquatic life presented in this report. USEPA also recommends the above criteria in its "National Recommended Water Quality Criteria Notice" (USEPA 1998) pursuant to section 304(a) of the Clean Water Act (CWA) for freshwater aquatic life. Although these criteria are not required, they provide guidance for States under CWA section 303 (c) in developing and adopting water quality standards. These standards provide guidance in setting discharge limits in National Pollutant Discharge Elimination System (NPDES) permits. The criteria are based on the latest scientific knowledge and peer review by qualified independent experts. In general, USEPA recommends that States, "should take action to adopt new or revised water quality critera necessary to protect designated uses of their waters," within five years from the publication of USEPAs water quality criteria.

Permitting and Monitoring

Waste Discharge Requirement permits issued by the Regional Board within the Russian River do not contain aluminum limits nor requirements for monitoring the receiving waters for aluminum. However

permits do contain the narrative toxicity objective and are regulated per the statement below, excerpted from the toxicity objective:

"The survival of aquatic life in surface waters subjected to a waste discharge, or other controllable water quality factors, shall not be less than that for the same water body in areas unaffected by the waste discharge..."

Analysis of LHR versus Water Quality Objective

Regional Water Board Objective

The Russian River chemical constituents objective contained in the *Water Quality Control Plan for the North Coast Region* is as follows:

"Waters designated for use as domestic or municipal supply (MUN) shall not contain concentrations of chemical constituents in excess of the limits specified in California Code of Regulations, title 22, Chapter 15, Division 4, Article 4, Section 64435 (Tables 2 and 3), and section 64444.5 (Table 5), and listed in Table 3-2 of this Plan."

Table 3-2 lists maximum aluminum concentration of 1.0 mg/L ($1000 \mu g/L$) for the purposes of groundwater and surface water discharges and cleanup. This applies to waters used as domestic or municipal supply (MUN).

Maximum aluminum concentrations for designated COLD (Cold Freshwater Habitat), and RARE (Rare, Threatened, or Endangered Species), MIGR (Migration of Aquatic Organisms), and SPWN (Spawning, Reproduction, and/or Early Development) beneficial uses are not listed specifically, but are covered indirectly in the narrative objective, partially stated below:

All waters shall be maintained free of toxic substances in concertrations that are toxic to, or that produce detrimental physiological responses in human, plant, animal, or aquatic life.

Conclusion

The aluminum concentration water quality criterion of a maximum of 750 μ g/L Al CMC and 87 μ g/L Al CCC supports the LHR for salmonid species within the Russian River. The permitting process administered by the Regional Board should be adjusted in assuring aluminum concentration levels will remain within the range required by Russian River salmonid species.

Staff Recommendation

The water quality criterion of 750 μ g/L Al CMC and 87 μ g/L Al CCC for aluminum is protective of the Species. It is recommended that this objective be considered for adoption into the *Water Quality Control Plan for the North Coast Region* for the protection of aquatic life in the Russian River watershed.

References Cited

Faust, Samual D. 1981. Chemistry of Natural Waters. Ann Arbor Science Publishers, Inc., Michigan.

USEPA. 1998. National Recommended Water Quality Criteria; Notice; Republication. Federal Register, Vol. 63, No. 237: December 10, 1998.

- USEPA. 1988. Ambient Water Quality Criteria for Aluminum 1998. U. S. Environmental Protection Agency: #440/5-86-008
- USEPA. 1985. Guidelines for deriving numerical national water quality criteria for the protection of aquatic organisms and their uses. U. S. Environmental Protection Agency: PB85-227049.

BARIUM

Background

Barium occurs naturally in a variety of compounds. Barium sulfate and barium carbonate are relatively insoluble. Barium acetate, barium chloride, barium hydroxide, barium nitrate, and barium sulfide are more water soluble, but it appears that barium in general is less cumulative in the body than other metallic poisons. Anthropogenic sources of barium include the oil and gas industries and the manufacture of paints, bricks, tiles, glass, rubber, and pesticides.

Life History Requirements (LHR)

Bell (1986) suggested a limit of 5.0 mg/L (5,000 µg/L) to protect fish and aquatic life from toxic effects. USEPA 1986) suggested that the soluble barium concentration in fresh water would have to exceed 50 mg/L (50,000 µg/L) before toxicity to aquatic life would be expected. "In most natural waters, there is sufficient sulfate or carbonate to precipitate the barium present in the water as a virtually insoluble, non-toxic compound. Recognizing that the physical and chemical properties of barium generally will preclude the existence of the toxic soluble form under usual fresh water conditions, a restrictive criterion for aquatic life appears unwarranted" (USEPA 1986). No specific numeric criterion was found for salmonids.

Barium Objectives

The Russian River chemical constituents numeric objective for designated use MUN contained in the *Water Quality Control Plan for the North Coast Region* is as follows:

"Waters designated for use as domestic or municipal supply (MUN) shall not contain concentrations of chemical constituents in excess of the limits specified in California Code of Regulations, Title 22, Chapter 15, Division 4, Article 4, Section 64435 (Tables 2 and 3), and Section 64444.5 (Table 5), and listed in Table 3-2 of this Plan."

Table 3-2 lists maximum barium concentration of 1.0 mg/L (1000 µg/L) for the purposes of groundwater and surface water discharges and cleanup as human health criterion (waters used as domestic or municipal supply, MUN.

Maximum barium concentrations for designated COLD (Cold Freshwater Habitat), and RARE (Rare, Threatened, or Endangered Species), MIGR (Migration of Aquatic Organisms), and SPWN (Spawning, Reproduction, and/or Early Development) beneficial uses are not listed. However, the narrative objective for toxic pollutants is intended to protect aquatic life:

All waters shall be maintained free of toxic substances in concentrations that are toxic to, or that produce detrimental physiological responses in human, plant, animal, or aquatic life. Compliance with this objective will be determined by use of indicator organisms, analyses of species diversity, population density, growth anomalies, bioassays of appropriate duration, or other appropriate methods as specified by the Regional Water Board.

The survival of aquatic life in surface waters subjected to a waste discharge, or other controllable water quality factors, shall not be less than that for the same water body in areas unaffected by the waste discharge, or when necessary for other control water that is

consistent with the requirements for "experimental water" as described in Standard Methods for the Examination of Water and Wastewater, 18th Edition (1992). As a minimum, compliance with this objective as stated in the previous sentence shall be evaluated with a 96-hour bioassay.

In addition, effluent limits based upon acute bioassays of effluents will be prescribed. Where appropriate, additional numerical receiving water objectives for specific toxicants will be established as sufficient data become available, and source control of toxic substances will be encouraged.

Permitting and Monitoring

The current Waste Discharge Requirement permits issued by the Regional Board within the Russian River do not contain effluent limitations nor requirements for monitoring the receiving waters for barium. Barium is not a likely constituent in waste from Russian River dischargers, and based on its chemical properties and the discharge restrictions (wintertime discharge only) for the Russian River watershed, the current regulatory approach is protective.

Staff Recommendation

No change.

The existing narrative objective for toxic pollutants contained in *the Water Quality Control Plan for the North Coast Region* is protective of COLD, MIGR, and SPWN beneficial uses with respect to barium.

Regional Board staff also recommend that the RARE beneficial use be designated to the Russian River watershed and that the above conditions with respect to barium apply.

References Cited

Bell, M. C., 1986. Fisheries Handbook of Engineering Requirements and Biological Criteria. US Army Corps. of Engineers, Office of the Chief of Engineers, Fish Passage Development and Evaluation Program, Portland, Oregon.

USEPA. 1986. Quality criteria for water – 1986. U. S. Environmental Protection Agency, Office of Water, EPA 440/5-86-001.

NUTRIENTS

Background

Nitrogen and phosphorus are essential growth nutrients affecting the productivity of aquatic ecosystems. While other elements affect productivity, this review focuses primarily on nitrogen and phosphorus constituents and cycles and how they affect the federally listed endangered salmonid species (Species) and other species within the Russian River watershed.

Nutrient concentrations vary throughout the watershed both in time and space as a result of the many biotic and abiotic processes operating with the ecosystem. Precipitation, geologic weathering, erosion, chemical exchange, physical adsorption and absorption, transport and retention in surface waters, and biotic uptake and release influence nutrient cycling and nutrient movement through the watershed. The chemistry of the surface waters is determined in part by the age and composition of the parent geology that contains chemical constituents that contribute nutrients such as nitrogen and phosphorus. The particular biota of an aquatic ecosystem is a primary influence in the chemical parameters that result from cycling processes such as photosynthesis, respiration, food consumption and physical retention. Aquatic organisms, from microbes to vertebrates, and their colonization within stream substrates, may significantly impact nutrient cycling.

The chemical and nutrient composition in surface waters may be greatly influenced by regional climate. Direct input of constituents by precipitation and the hydrologic regime which are both determined by climate, will cause evaporation, dilution, geologic weathering, runoff patterns, and nutrient movement.

The delivery and transport of sediment, nutrients and other materials are also influenced by the presence and conditions of the vegetative floodplain along the river. The plant communities of the floodplain filter dissolved nutrients before they enter adjacent surface waters and may account for 60% - 90% of the nitrogen and phosphorus in transport (Lowrance et al. 1984, Peterjohn and Correll 1984). The natural cycling of nutrients within a watershed may be substantially changed when the riparian structure is altered. Alteration or elimination of floodplains is one of the main anthropogenic alterations affecting nutrient cycling in lotic ecosystems (Smith et al. 1987, Junk et al. 1989, Sparks et al. 1990).

The hyporheic zone, the area of waterflow in the ground adjacent to and beneath the streambed, influences nutrient cycling, temperature modification, dissolved oxygen microbial processes, and provides refugia for many of the aquatic organisms (Pinay and Decamps 1988, Stanford and Ward 1988, Triska et al. 1990, Valett et al. 1990, Hendricks and White 1991). The hyporheic zone may cover several meters below and laterally across the area below the channel bed and 30% - 60% of the total flow may occur in this zone. Where the channel bed is porous or when there are low flow conditions, the amount of flow may exceed 60%. In desert, forest, or grassland ecosystems, most of the nutrient uptake in a stream may take place in the hyporheic zone (Duff and Triska 1990).

Nitrogen and phosphorus, though necessary for sustaining life, may also have profound deleterious effects on surface waters and aquatic life. Excessive and inappropriate application of these chemicals create the potential of movement from land to water. Soil type, climatic conditions, and tillage practices in the local area will determine the extent of nutrient transport. Highly mobile nitrate nitrogen leaches readily into groundwater, volatizes in the atmosphere, or moves from land to nearby surface waters. Phosphate, which is less mobile than nitrate, adheres to soil particles and enters surface waters through erosion processes. The effects of excessive nutrient inputs to an aquatic syustem are realized in algal growths,

drastic swings in dissolved oxygen and pH, and a resultant change in the characteristics of the waterbody that cause changes in the diversity of aquatic organisms.

Nutrient pollution that causes an unbalanced aquatic ecosystem may lead to elimination of sensitive aquatic species. The resultant degradation and simplification of the system's food webs and species diversity creates an unstable ecosystem in a weakened state, rendering it vulnerable to other ecological disturbances. Sensitive species such as trout are threatened due to low dissolved oxygen (DO) and in extreme situations, possible toxicity from hydrogen sulfide and methane gases released by anaerobic micro-organisms. Blue-green or dinoflagellate algal blooms also produce endo- or exotoxins that may cause mass fish mortality. Especially susceptible to the effects of eutrophication are aquatic organisms with slow reproduction and long life spans that require long periods of stable conditions.

Eutrophication / Algae Proliferation

Inputs of nutrients into a stream or river may promote robust aquatic plant growth and large inputs can induce prolific algal blooms leading to eutrophication. The decomposition of excessive aquatic vegetation significantly increases the biochemical oxygen demand (BOD) of the water, causing a sharp decline in the amount of DO. The effects of eutrophication directly influence the ability of fish to satisfy their oxygen demands (Spence et al. 1996).

Nutrient input may change the natural background color of a water body due to excessive growth of microscopic phytoplankton. Depending on the types of the phytoplankton species, the water may vary in shades of green, blue-green, red, gray, or yellow (USDA 1991).

The diversity and abundance of benthic aquatic species may be greatly compromised by eutrophication. Mayflies, stoneflies, caddisflies, water-penny and riffle beetles are especially intolerant to inputs of excess nutrients. These species, which are critical food for salmonids, will be replaced by more nutrient tolerant species such as chironomids and blackflies in a polluted aquatic environment.

High algal productivity impairs the photosynthesis of submersed aquatic vegetation due to shading. This decline in aquatic vegetation may dangerously reduce food sources and essential habitat for aquatic life as well as waterfowl and terrestrial species.

Algal production is directly related to the levels and correlation of nitrogen (N) and phosphorus (P) in the water. Algal cells have a N:P ratio of approximately 7:1. Theoretically, 7:1 ratio or greater will perpetuate significant algal growth.

Nutrients alone do not control or determine the presence and extent of algae growth. Attached and planktonic algae in a river or stream are controlled by various environmental parameters. The greatest influences are from flow, substrate type, riparian vegetation for shading, water clarity or turbidity, and nutrients. The general view that phosphorus is the major limiting factor to algae growth may be overly simplistic. Other environmental factors will be limiting not only in different watersheds and stream reaches but also within the same site depending on season or other dynamic conditions such as weather.

Phytoplankton and attached algae readily use nitrate and ammonia forms of nitrogen and the phosphorus in the form of orthophosphate. Horne and Goldman (1994) present nutrient concentrations for typical rivers:

Nitrate: 0.003 to 7.0 mg-N/L Ammonia: 0.005 to 10.0 mg-N/L Orthophosphate: 0.001 to 1.0 mg-P/L

Maximum concentrations for unpolluted rivers were predicted to be approximately:

Nitrate: 5.0 mg-N/L Orthophosphate: 0.01 mg-P/L

Where there is adequate riparian canopy cover, attached and planktonic algae growth will be limited due to lack of sunlight. Riparian vegetation also utilize nutrients and prevent or reduce nutrient movement into the water body.

Water flow has an affect on the quantity and type of algae growth in a river or stream. In shallow conditions where fast flow and the flushing rate exceeds the algal growth rate, attached algae production is high. Where there is a slower rate of flow and the algal growth rate exceeds the flushing rate, the suspended phytoplankton will dominate. This is where large algal blooms are found.

Life History Requirements

While nitrogen and phosphorus are essential nutrients for fish, life history requirments for water column chemistry are not appropriate, nor available. The concern for protection of the Species with regard to nutrients comes in the relationships of biostimulation from nutrient inputs to dissolved oxygen, pH and other factors as discussed above, and from concerns about toxic components in the broad category of "nutrients," such as ammonia.

Water Quality Objectives

National standards are not currently established for algae populations, per se. Some states and other levels of government may use narrative language addressing eutrophications or excessive plant growth within their water quality criteria/standards for nitrogen and phosphorus.

USEPA is evaluating excessive aquatic plant growth such as algae in surface water. Stream nutrient dynamics, stream habitat, including temperature and shading, turbidity, and algal growth processes will be analyzed. This will lead to EPAs development of numeric nutrient criteria guidance to protect against eutrophication of lakes, streams, rivers, wetlands, and estuaries near coastal waters. The goal is to complete development of these criteria guidances by the end of the calendar year 2000. EPA anticipates that states will adopt nutrient criteria for waters that have not already adopted nutrient standards for overenrichment no later than the end of calendar year 2003.

The North Coast Region's Basin Plan contains a narrative standard that applies to nutrients in general by prohibiting biostimulatory substances:

Waters shall not contain biostimulatory substances in concentrations that promote aquatic growths to the extent that such growths cause nuisance or adversely affect beneficial uses.

The Lahontan Regional Water Quality Control Board's narrative "Algal Growth Potential" water quality objective for certain hydrologic units within its region reads,

"The mean monthly mean of algal growth potential shall not be altered to the

extent that such alterations are discernible at the 10 percent significance level."

The Santa Ana Regional Water Quality Control Board's narrative water quality objective for "Algae" states: "Waste discharges shall not contribute to excessive algal growth in inland surface receiving waters."

1. Nitrogen

Using historical nutrient concentrations from the Pajaro River and Llagas Creek watersheds, from undeveloped areas of the watershed, from nearby rivers and streams, and nutrient water quality objectives for other rivers in California, a water quality objective for total inorganic nitrogen (ammonia, nitrite and nitrate summed as N) of 1.2 mg-N/L inorganic nitrogen was recommended as a water quality objective for the Central Coast Regional Water Quality Control Board (San Jose State University and Merritt Smith Consulting 1994).

In December, 1999, USEPA published the 1999 Ammonia Update which contains EPA's current freshwater aquatic life criteria for ammonia. The revisions in the new criteria from the previous 1984 criteria are:

- Acute ammonia criterion is now dependent on pH and fish species and not on temperature;
- Chronic ammonia criterion is now dependent on pH and temperature;
- Chronic ammonia criterion is now dependent on the presence or absence of early life stages (ELS) of fish:
- Ammonia criteria are expressed only as total (un-ionized plus inonized) ammonia, whereas the 1984 criteria were based on un-ionized ammonia.

1999 Acute (CMC) Values for Ammonia as Functions of pH and Fish Species (Freshwater)

pH	Salmonids present	Salmonids absent
7	24.1 mg N/L	36.1 mg N/L
8	5.62 mg N/L	8.40 mg N/L

1999 Chronic (CCC) (example) Values for Ammonia as Functions of Temperature and pH Early Life Stages of Fish Present (Freshwater)

(22002110002)	
pH=7	pH=8
5.91 mg N/L	2.43 mg N/L
5.91 mg N/L	2.43 mg N/L
4.15 mg N/L	1.71 mg N/L
2.18 mg N/L	0.897 mg N/L
	pH=7 5.91 mg N/L 5.91 mg N/L 4.15 mg N/L

USEPA recommends that the ELS-absent ammonia criteria be administered specifically to the various classes of waterbodies. States and Tribes should consider they types of watersheds and eco-regions and fisheries diversity. In California and the Pacific Northwest where different speices of salmonids spawn throughout the year, modification of the criteria based on ELS presence or absence may not be reasonable. (USEPA 1999)

2. Phosphorus

The USEPA (1986) total phosphorus water quality criteria for freshwater to control algal growth should not exceed:

0.05 mg/L in streams discharging into lakes or reservoirs 0.025 mg/L within a lake or reservoir

 $0.1\ \mathrm{mg/L}$ total phosphorus in streams or flowing waters not discharging into lakes or reservoirs.

The Central Coast Regional Water Quality Control Board recommended a phosphate objective based on a calculation derived from the "cellular composition of algae which corresponds to a ratio of approximately 7-10:1 N:P by weight." The recommended objective for phosphorus was 0.12 mg-P/L phosphate (San Jose State University and Merritt Smith Consulting 1994).

A summary of water quality objectives in California relating to nutrients appears below:

Regional Water Quality Control Boards	Water Quality Objectives
North Coast , Region 1	Biostimulatory narrative: "Water shall not contain biostimulatory substances which promote aquatic growths in concentrations that cause nuisance or adversely affect beneficial
	uses." Nitrate-N (as NO ₃): 45mg/L for MUN beneficial uses.
Central Valley, Region 5	Biostimulatory: narrative
Central Coast, Region 3	Biostimulatory: narrative Nitrate (NO ₃): 45 mg/L for MUN uses 0.06 mg/L N – San Lorenzo River
Colorado River Basin, Region 7	Biostimulatory: narrative Nitrate and Phosphate Narrative: Nitrate and phosphate limitations will be placed on industrial discharges to New and Alamo Rivers and irrigation basins on a case-by-case basis, taking into consideration the beneficial uses of these streams.
Lahontan, Region 6	Biostimulatory: narrative Algal Growth Potential: The monthly mean of algal growth potential shall not be altered to the extent that such alterations are discernible at the 10 percent significance level N, P, NO ₃ -N, PO ₄ ,NO ₃ as NO ₃ : See Water Quality Control Plan for the Lahontan Region 10/94.
San Diego, Region 9	Biostimulatory Narrative: "Inland surface waters, bays and estuaries and coastal lagoon waters shall not contain biostimulatory substances in concentrations that promote

	aquatic amounth to the autout that auch amounths
	aquatic growth to the extent that such growths
	cause nuisance or adversely affect beneficial
	uses. Concentrations of nitrogen and
	phosphorus, by themselves or in combination
	with other nutrients, shall be maintained at
	levels below those which stimulate algae and
	emergent plant growth. Threshold total
	phosphorus(P) concentrations shall not exceed
	0.05 mg/L in any stream at the point where it
	enters any standing body of water, nor 0.025
	mg/L in any standing body of water. A desired
	goal in order to prevent plant nuisance in
	streams and other flowing waters appears to be
	0.1 mg/L total P. These values are not to be
	exceeded more than 10% of the time unless
	studies of the specific water body in question
	clearly show that water quality objective
	changes are permissible and changes are
	approved by the Regional Board. Analogous threshold values have not been set for nitrogen
	compounds; however, natural ratios of nitrogen
	to phosphorus are to be determined by
	surveillance and monitoring and upheld. If data
	are lacking, a ration of N:P = $10:1$, on a weight
	to weight basis shall be used.
	Nitrate as NO ₃): 45 mg/L for MUN uses
	Nitrate + Nitrite (sum as Nitrogen): 10 mg/L for
	MUN uses
	Nitrite (as Nitrogen): 1 mg/L for MUN uses
San Francisco, Region 2	Biostimulatory: narrative
Sun Francisco, Region 2	"Chlorophyll-a narrative: "changes in
	chlorophyll-a and associated phytoplankton
	communities follow complex dynamics that are
	sometimes associated with a discharge of
	biostimulatory substances. Irregular and
	extreme levels of chlorphyll a or phytoplankton
	booms may indicate exceedance of this
	objective and require investigation."
	and 50 µg/L chlorophyll-a upstream from
	Carquinez Bridge???
	Nitrate (NO ₃): 45 mg/L for MUN uses
	Nitrate + Nitrite: 10 mg/L for MUN uses
	Nitrite: 1 mg/L for MUN uses
Santa Ana, Region 8	Algae Narrative: "Waste discharges shall not
	contribute to excessive algal growth in inland
	surface receiving waters."
	Nitrate-nitrogen concentrations shall not exceed
	45 mg/L (as NO ₃) or 10 mg/L (as N) in inland

	surface waters designated MUN as a result of controllable water quality factors." Phosphorus and Nitrates: total P/N load will be reduced by 50% by 2012 ????
Los Angeles, Region 4	Biostimulatory: narrative
	Nitrate-N (NO ₃): 45 mg/L for MUN uses
	Nitrite (NO ₃ -N): 10 mg/L for MUN uses
	Nitrite (NO2-N): 1 mg/L for MUN uses

Effects Of Nutrients On The Species

Critical to life history requirements (LHR) of the Species are high levels of DO. Inadequate conditions may affect the growth and development of embryos and alevins, the growth of fry, and the swimming ability of adult and juvenile migrants (Spence, et al. 1996). Reductions in DO levels from excessive nutrient enrichment and other factors are deleterious to the Species as well as invertebrates and other aquatic organisms.

In natural freshwater ecosystems, nitrate-nitrogen dissipates readily and its concentrations are rarely toxic to the Species. Nitrate, formed by nitrification, the oxidation of ammonia, may exist in high concentrations in surface waters. It is essentially nontoxic to aquatic vertebrates and invertebrates. Nitrate levels greater than 1300 ppm result in acute LC50 for salmonids (Spence et al. 1996). The deleterious effects of nitrates on the Species are associated with eutrophication and lowered DO levels Ammonia acts as an acute toxicant to salmonids dependent on pH and temperature when all other factors are held constant. As discussed in the objectives section above, the unionized fraction is the toxic form and increases with increased pH. Low DO will exacerbate the toxic effects of ammonia.

Phosphorus, which occurs in surface water in the form of phosphate, is found in very minimal concentrations in natural freshwater systems. Considered nontoxic to aquatic vertebrates and invertebrates, it's effects on the Species are related to eutrophication of the aquatic ecosystem.

Permitting and Monitoring

NPDES permits issued by the Regional Board within the Russian River watershed do not contain nutrient effluent limitations. Requirements for monitoring effluent and the receiving water are as follows:

Nitrate Nitrogen: Five of 18 dischargers' permits have requirements for monitoring effluent and/or the receiving water

Ammonia Nitrate and Unionized Ammonia: Four of 18 dischargers' permits have requirements for monitoring effluent and/or the receiving water

Phosphorous: Three of 18 dischargers' permits have requirements for monitoring effluent and/or the receiving water

Analysis of LHR versus Water Quality Objectives

The current narrative nutrient (Biostimulatory Substances) objective and the Nitrate-N (as NO3) objective for the Municipal Supply beneficial use by themselves may not be protective of the Species. Numeric objectives for dissolved oxygen and pH are intended to protect the Species in the event of biostimulation in a waterbody. However, specific numeric objectives for Nitrate-Nitrogen (NO3), Phosphorus,

Ammonia, and Chlorophyll-a would serve to more adequately define the narrative objective and protect aquatic life.

Recommendations

Develop site-specific objectives for nutrients using as a framework EPAs guidance to develop numeric nutrient criteria, expected to be available by January 1, 2001. Such objectives would be site-specific taking into account local conditions and seasonal variation. A priority would be to incorporate the ammonia criteria into the Basin Plan to address waterbodies identified as impaired by nutrients (Estero Americano, Estero de San Antonio, Americano Creek, Klamath River, and Stemple Creek) and protect those not yet impaired. Nitrate and phosphorus need to be addressed separately, while retaining the current narrative objectives.

In order to best protect the Species, it will be necessary to conduct site-specific surveys and develop objectives accordingly to ensure that general one-number objectives for the entire watershed do not compromise highly sensitive species and/or sensitive habitats. Site specificity may also be necessary to designate objectives that can be realistically obtained in less sensitive locations within the Russian watershed such as the Laguna de Santa Rosa. The development of site-specific objectives will have to be prioritized to the most important areas in the watershed regarding the Species, whether that be protecting refugia, restoring prior areas of Species distribution, or addressing the worst problem areas first.

References Cited

Lahontan Region Water Quality Control Board. (1994). Water quality control plan, 1994.

North Coast Regional Water Quality Control Board. 1996. Water quality control plan – North Coast Region.

San Francisco Bay Region Water Quality Control Board. 1995. Water quality control plan, 1995.

San Jose State University and Merritt Smith Consulting. 1994. <u>The establishment of nutrient objectives, sources, impacts, and best management practices for the Pajaro River and Llagas Creek, Department of Civil Engineering and Applied Mechanics, February, 1994.</u>

Santa Ana Regional Water Quality Control Board. 1995. Water quality control plan,

- Spence, B. C., G. A. Lomnicky, R. M. Huges, and R. P. Novitzki. (). An ecosystem approach to salmonid conservation. ManTech Environmental Research Services Corp., Corvallis, OR, TR-4501-96-6057
- Soil Conservation Service. 1991. Water quality guide: surface waters. U. S. Department of Agriculture, Soil Conservation Service, SCS-TP-161.
- USEPA, 1986, Quality criteria for water 1986. U. S. Environmental Protection Agency, EPA 440/5-86-001.

- USEPA. 1999 Update of ambient water quality criteria for ammonia. U.S. Environmental Protection Agency, EPA-822-R-99-014
- (As cited in Spence, B. C., G. A. Lomnicky, R. M. Huges, and R. P. Novitzki, An ecosystem approach to salmonid conservation, TR-4501-96-6057. ManTech Environmental Research Services Corp., Corvallis, OR)
- Duff, J. H. and F. J. Triska. 1990. Denitrification in sediments from the hyporheic zone adjacent to a small forested stream. Canadian Journal of Fisheries and Aquatic Sciences 47:1140-1147.
- Hendricks, S. P., and D. S. White. 1991. Physiochemical patterns within a hyporheic zone of a Northern Michigan River, with comments on surface water patterns. Canadian Journal of Fisheries and Aquatic Sciences 48:1645-1654.
- Junk, W. J, P. B. Bayley, and R. E. Sparks. 1989. The flood pulse concept in river-floodplain systems.
 Pages 110-127 in D. P. Dodge, editor. Proceedings of International Large River Symposium (LARS), Toronto, Ontario, 14-21 September 1986. Canadian Special Publication of Fisheries and Aquatic Sciences 106. Canadian Department of Fisheries & Oceans, Ottawa, Ontario.
- Lowrance, R., R. Todd, J. Fail Jr., O. Hendrickson Jr., R. Leonard, and L. Asmussen. 1984. Riparian Forests as nutrient filters in agricultural watersheds. Bio Scince 34:374-377.
- Peterjohn, W. T., and D. L. Correll. 1984. Nutrient dynamics in an agricultural watershed: observations on the role of a riparian forest. Ecology 65:1466-1475.
- Pinay, G., and H. Decamps. 1988. The role of riparian woods in regulating nitrogen fluxes between the alluvial aquifer and surface water: a conceptual model. Regulated Rivers: Research and Management 2:507-516.
- Smith, R. A., B. Alexander, and M. G. Wolman. 1987. Water-quality trends in the nation's rivers. Science 235:1607-1615.
- Sparks, R. E., P. B. Bayley, S. L. Kohler, and L. L. Osborne. 1990. Disturbance and recovery of large floodplain rivers. Environmental Management 14:699-709.
- Stanford, J. A. and J. V. Ward. 1988. The hyporheic habitat of river ecosystems. Nature 35:64-66.
- Triska, F. J., J. H. Duff, and R. J. Avanzino. 1990. Influences of exchange flow between the channel and hyporheic zone on nitrate production in a small mountain stream. Canadian Journal of Fisheries and Aquatic Sciences 47:2099-2111.
- Valett, H. M., S. G. Fisher, and E. H. Stanley. 1990. Physical and chemical characteristics of the hyporheic zone of a Sonoran Desert stream. Journal of the North American Benthological Society 9:201-215.

(as cited in San Jose State University Department of Civil Engineering and Applied Mechanics and Merritt Smith Consulting, The establishment of nutrient objectives, sources, impacts, and best management practices for the Pajaro River and Llagas Creek, February, 1994).

Horne, A. J. and C. R. Goldman. 1994. Limnology (second edition). McGraw Hill, Inc. New York. 576 pages.

APPENDIX A

Analysis of Russian River Water Quality Conditions With Respect to Water Quality Objectives for the period 1988 through 1999

DRAFT INTERIM REPORT

Prepared under contract to the Sonoma County Water Agency Agreement No. 7-904-110-0 Task 5.C.1.c

June 12, 2000

by

Peter W. Otis
Environmental Specialist
Regional Water Quality Control Board
5550 Skylane Boulevard, Suite A
Santa Rosa, CA 95403
707-576-2662
otisp@rb1.swrcb.ca.gov

Background and Introduction

In 1998, the Sonoma County Water Agency (SCWA) and State Water Resources Control Board (SWRCB) on behalf of the North Coast Regional Water Quality Control Board (NCRWQCB) entered into an agreement which provided, in part, a "...review of NCRWQCB's water quality control plan for the Russian River Watershed to determine whether existing NCRWQCB water quality standards, objectives, and procedures provide adequate protection to listed and unlisted species...".

Section 5.C.1.a and 5.C.1.b, of the above agreement and Task C.2 of the SCWA Workplan for State Fiscal Year 1999-2000 (Workplan), states that the NCRWQCB "Prepare paper discussing whether existing or proposed standards are being attained within the Russian River Watershed."

This paper is prepared pursuant to Task C. 2 of the Workplan.

Watershed Description

The Russian River watershed encompasses an area of approximately 1,434 square miles within Mendocino and Sonoma Counties and has a perimeter length 262 miles. The main stem river length is approximately 110 miles (DWR 1997). The river has 23 major tributaries (DWR-1997) and over 100 minor tributaries with an aggregate length of approximately 1,850 miles (CARA 1997).

From the confluence of the East and West Forks, approximately two miles north of the City of Ukiah, the river meanders in a southerly direction through the Ukiah Valley, Hopland Valley, Alexander Valley, Fitch Mountains, Healdsburg Valley and through the gorge of the coastal range mountains to the Pacific Ocean at Jenner.

The morphology of the watershed is highly varied. Approximately 43% of the watershed has slopes of less than 7%. Much of this area is fairly level and consists of the Santa Rosa Plains, Alexander Valley, Hopland Valley, Ukiah Valley, Redwood Valley and Potter Valley (DWR, 1997).

Approximately 30% of the watershed has slopes of between 7 and 15% while over 27% has slopes in excess of 15% with high to very high erosion potential (CARA 1997).

The channel characteristics of the streams within the Russian River basin vary greatly. In the upper portions of most tributary streams, the canyons are characterized by stable, deep and narrow channels. As the stream approaches the main stem of the river, the gradient flattens and the slopes become gentler. The Russian River channel above Cloverdale ranges between 150 and 300 feet wide and 10 feet deep with an average gradient of 8.5 feet per mile. In the lower reaches of the river, the river channel is shallow and wide. Below Cloverdale, the channel averages about 750 feet wide and 4 feet deep with an average gradient of 2 feet per mile (SCWA 1995).

Throughout the watershed, rainfall averages 44.16 inches per year. However, almost 50% of the watershed receives 45 inches or more of annual rainfall, most of which is concentrated in the coastal mountains on the western slope of the basin or the extreme eastern slope between Sonoma and Napa Counties. Some of the highest rainfall amounts are found in the coastal range in the Austin Creek watershed which has an annual rainfall of over 75 inches per year.

There are sixty-two dams in the watershed; the two largest are Warm Springs Dam on Dry Creek in Sonoma County and Coyote Valley Dam on the East Fork of the Russian River in Mendocino County. The dams are owned and operated by the USACOE and the associated drinking water reservoirs are operated by the SCWA.

Warm Springs Dam on Dry Creek was constructed in 1982 and impounds 381,000 Acre Feet (A/F) of water in Lake Sonoma. Lake Sonoma is the primary drinking water reservoir for the SCWA and has a surface area of 3,600 acres and drains a 130 square mile area of the Warm Springs Creek and Dry Creek watersheds.

Coyote Valley Dam on the East Fork of the Russian River was constructed in 1959 and impounds 122,400 Acre Feet (A/F) of water in Lake Mendocino. Lake Mendocino has a surface area of 1,922 acres and drains a 105 square mile basin. Lake Mendocino also receives approximately 159,000 A/F of water annually from the Eel River through the Potter Valley hydroelectric project diversion tunnel.

Much of the Russian River valley areas have been converted to agriculture, predominately vineyard and grazing rangeland. Conversion of the sloped hillside rangeland and forest areas to vineyards is rapidly occurring.

Riparian habitat along the main stem river and its tributaries in the floodplain, has been consumed by urban or agricultural development and occurs only in thin, discontinuous strips. In the river's middle reach, during the period from 1942 to 1990, over 34% of the riparian habitat has been lost (DWR 1997).

Hydrology

The hydrology of the Russian River is typical of most northern California coastal river systems. The river is characterized by high flows in the winter and low flows during the summer with an average annual runoff of 1,610,000 A/F annually. Annual runoff varies substantially from a low of 64,000 AF in 1977 to a high of 4,300,000 AF in 1983. Since there is very little snow in the watershed, virtually all the runoff is the direct result of rainfall, 95% of which occurs during the months of October to May.

There is extensive development in the basin which significantly effects the flow regime in the main stem and tributaries. Currently there are approximately 1,326 water rights permits recorded in the Russian River watershed. Direct diversions total 5,096 cubic feet per second (cfs) and

storage totals 529,000 acre feet annually (DWR 1997). Since many of these diversions are for agricultural irrigation and frost protection, there is substantial water demand during the spring and summer season when instream flow is critically important for salmonids (DWR 1997).

The SCWA is the largest water diverter within the watershed and has four water rights permits for the operation of the Russian River Project. In addition to authorizing the storage of 367,500 AF in Lake Sonoma and Lake Mendocino, these permits allow the diversion and re-diversion of up to 180 cfs or 75,000 AF annually at the Wholer-Mirabel pumping plant. These permits authorize the use of water in the SCWA service area as well as in areas outside the basin including the Marin Municipal Water District and the North Marin Water District (DWR 1997).

The flow in the main stem of the Russian River is essentially controlled by SCWA's coordinated operation of Lake Mendocino and Lake Sonoma and by PG&E's operation of the Potter Valley hydroelectric power project (DWR 1997).

Flow in the tributaries follows the rainfall runoff regime with modifications due to small dams and diversions. Each tributary differs in the extent of hydrologic modification but few of the subwatersheds are without diversions or dams. Even if not dammed or diverted, tributaries within urbanized watersheds have become very flashy in response to the high volume of storm runoff generated by extensive developed and paved areas.

As a consequence of urban development, groundwater recharge has been reduced or eliminated in many areas of the watershed. This lack of recharge, combined with the extraction of groundwater for domestic, municipal and agricultural use, has caused a significant drop in the water table in many areas. As the floodplain continues to be developed for irrigated agriculture, more wells are being installed in the riparian zone, accelerating groundwater overdraft.

Although difficult to assess throughout the watershed, the reduction of cool groundwater infiltration has most certainly had an effect on summertime flows and water temperatures. The infiltration of cool groundwater along with sufficient riparian cover, helped establish the thermal refugia that existed in the isolated pools in the pre-development river regime. The pools became thermally stratified with the cool bottom layer providing a refuge for salmonids holding over for the summer. Due to a combination of circumstances, most of these pools are now lost. Of the main stem pools that remain, the lack of riparian cover and cool groundwater infiltration, combined with high summertime flows that scour the pools and breakdown stratification, has eliminated their value as refugia.

Gravel mining in the main stem, especially in the middle region of the river, has significantly altered the morphology of the riverbed and associated aquifers. Prior to the 1960's, the entire river bed was mined down to a depth of about 55 feet. As a direct result of the mining, the water table dropped, riparian habitat dried up and the shallow floodplain wells went completely dry.

In the 60's, the gravel extraction techniques changed from dredging the riverbed to mining the floodplain terraces. Gravel extraction has created huge, deep pools in the floodplain terrace

aquifers. The pools are separated from the active channel by thin, unreinforced levees. There is concern that floodwaters could overtop the levees and "capture" a pit. If this should occur, the river bed will be drastically lowered resulting in increased downcutting and bank erosion.

Along the 9-mile aquifer from Healdsburg to Wohler bridge, there are 14 gravel extraction pits some up to 70 feet deep (Griffin 1998). As the pools fill in, they trap sediment. The side walls of the pit become clogged with silt and plug the flow of the underground water through the remaining aquifer resulting in a reduction of aquifer filtering and storage capacity.

It has been estimated that 50,000 acre feet of aquifer water storage and filtering capacity has been forever lost (Griffin 1998).

Analysis Methodology

The data used in this analysis have been obtained from a number of sources.

Temperature, dissolved oxygen, pH, and nutrient data were taken from the North Coast Regional Water Quality Control Board's Russian River Water Quality Monitoring database and consist of grab sample data collected from main stem river stations during the years 1988 through 1999.

Additional temperature data for main stem and tributary stations were obtained from:

U. S. Army Corps of Engineers (USACOE) Sonoma County Water Agency (SCWA) Mendocino County Water Agency (MCWA) California Department of Fish and Game (CDFG)

These data are from continuous monitoring devices, usually small, self-contained temperature dataloggers. Although called "continuous monitoring devices", these instruments measure temperature at discrete intervals during a 24-hour period. These intervals, referred to as the sampling interval, or frequency, vary between the datasets. Some datasets, notably from the USACOE, measure temperature every 15 minutes. Other datasets have sampling frequencies that vary from 1.6 to 2 hours.

For the purposes of our analysis, we have chosen three methods to evaluate the data, each method having its own advantage in depicting particular relationships among the numbers.

Time Series Plot

With this method, the entire dataset for the period is plotted as a series of points over time connected by a line. Overlaid on the plot is the proposed objective, e.g. for temperature, the maximum temperature limit of 75°F and the proposed appropriate Maximum Weekly Average Temperature (MWAT) for the time period. In addition, the daily average temperature and the

seven-day moving average of the daily average temperatures is calculated from the data and plotted on the chart as a continuous line.

This type of plot is a more qualitative view of the data and presents easy visualization of the daily swings as well as weekly and monthly trends, and the relationship between the data and proposed objectives. For temperature, the moving average of the daily average temperatures helps dampen the large diurnal (daily) swings in temperature and makes it easier to visualize long term trends that may not be as obvious from viewing the daily temperature series alone.

Box Plots

This approach is another way of viewing the same dataset. Box plots are designed to summarize the spread and the center of the data and are useful in comparing multiple groups of data. For the purposes of our analysis, we chose to group the data by month. A box plot is made up of a rectangular box divided into two halves by a horizontal line representing the median (middle) value of the dataset.

The upper half of the box represents the 75th percentile and the lower half represents the 25th percentile, the length of the box is thus the interquartile range (IQR). In other words, the entire box contains the middle 50% of the data. The vertical lines extending upward and downward from the box represent the adjacent values. The adjacent values are displayed as T-shaped lines that extend from each end of the box. The upper adjacent value is the largest observation that is less than or equal to the 75th percentile plus 1.5 times IQR. The lower adjacent value is the smallest observation that is greater than or equal to the 25th percentile minus 1.5 times IQR. Values outside the upper and lower adjacent values are called outside values. Values that are under three IQRs from the 25th and 75th percentiles are called mild outliers. Those values outside three IQRs are called severe outliers.

When making strict comparisons among the locations (medians) of various groups, a modified box plot called the notched box plot is used. Notched box plots are used to make multiple comparisons among the groups, or months. If the notches of two boxes do not overlap, the medians are most likely significantly different.

As in the time-series plot, the proposed objectives are overlaid on the plot to visualize how the monthly data relate to the proposed objective.

Cumulative Frequency Distribution

This type of plot is very useful in depicting the percentage of the data that lie above or below a certain value. In the case of temperature, these values would be the proposed upper maximum temperature and the MWAT values. In the case of dissolved oxygen, the values would be the proposed minimum DO concentrations for the appropriate life stage.

Using these three tools, we are able to summarize attainment of proposed objectives as well as compare different streams and quickly identify and rank those that have difficulty in achieving the existing or proposed objectives.

RESULTS

While this paper focuses on the analysis and discussion of water temperature and dissolved oxygen concentration, other parameters, notably pH and nutrients, were investigated as well.

рH

Review of the life history requirements for the listed species for pH indicate that our Basin Plan's pH objectives appear to be protective of those species.

Our initial examination of the NCRWQCB's dataset indicated that the objectives are being met with very few exceptions. We occasionally see an isolated pH measurement in excess of the high objective of 8.5. These measurements are generally coupled with a high DO concentration, indicating a transient elevation in pH due to photosynthetic consumption of dissolved carbon dioxide.

Nutrients

With respect to nutrients, the *Review of Russian River Water Quality Objectives* Draft Interim Report states:

"The current narrative nutrient (Biostimulatory Substances) objective and the Nitrate-N (as NO3) objective for the Municipal Supply beneficial use may not be protective of the Species. Specific numeric objectives for Nitrate-Nitrogen (NO3), Phosphorus, Ammonia, and Chlorophyll a would serve to more adequately define the narrative objective and protect aquatic life."

The Draft Interim Report recommends:

"...use the USEPA criteria for ammonia and phosphate as goals or interim targets within a framework to develop site-specific objectives".

Our initial examination of the NCRWQCB's dataset for the Russian River main stem indicated that the USEPA criteria for ammonia and phosphate objectives are being met.

The Laguna de Santa Rosa is a major tributary to Mark West Creek and joins the Russian River main stem at Mirabel, downstream of Wohler Bridge. In 1992 the Laguna was listed on the Clean Water Act's 303(d) list of impared waterbodies due to its inability to meet the Basin Plans dissolved oxygen objective and the USEPA's criteria for un-ionized ammonia.

A TMDL was established for the Laguna in 1993. As part of the TMDL, a Waste Reduction Strategy was adopted that addressed, in part, the reduction of nitrogen loading from point and nonpoint sources.

A comprehensive monitoring program was established to track the effectiveness of the Waste Reduction Strategies effect on water quality. Data from this program indicates that the Laguna generally meets the federal EPA's ammonia criteria (as amended in 1999) but may not consistently meet the phosphate objective of 0.1 mg/L total phosphorus "in streams or flowing waters not discharging into lakes or reservoirs."

Temperature and Dissolved Oxygen

Table 1 represents a summary of the objectives attainment analysis for temperature in the Russian River main stem and selected tributary stations. Table 2 represents a summary of the objectives attainment analysis for dissolved oxygen in the Russian River main stem. At this time, there is insufficient data on dissolved oxygen in the tributaries.

For the purposes of this analysis, temperature objectives as proposed in Alternative 2 of the *Review of Russian River Water Quality Objectives* Draft Interim Report, were followed.

Alternative 2 for temperature states:

The natural receiving water temperatures shall not exceed 64 °F, measured as a 7-day average of <u>average</u> stream temperatures (MWAT). Additionally, the maximum daily temperature shall not exceed 75 °F. Exceptions to this objective are that from November 1 through April 30 or when anadromous salmonid species are engaged in spawning, embryo incubation, or fry emergence, the maximum stream temperature shall not exceed 56 °F, measured as a 7-day average of <u>average</u> stream temperatures (MWAT). If there are insufficient data to establish a 7-day average of average temperatures, 64 °F or 56 °F shall be applied as an instantaneous maximum. Additionally, at no time shall the temperature be increased by more than 5 °F above natural receiving water temperatures. If anthropogenic sources prevent achievement of the 64 °F MWAT and 75 °F daily maximum temperature objectives, efforts should be made to develop temperature management plans aimed at reducing stream temperatures.

Dissolved oxygen objectives as proposed in Alternative 2a of the draft were followed.

Alternative 2a for dissolved oxygen states:

Add a DO goal to current general DO objective and Table 3-1 objectives that includes a minimum DO criteria of 10.0 mg/l during critical egg incubation and early larval stage periods in streams designated SPWN for salmonids and RARE for an anadromous salmonid species. When natural

conditions, such as temperature, make 10.0 mg/l unattainable, DO should be at saturation.

The tables are a matrix listing each sampling point and the percentage of the associated measurements that exceed the proposed objectives. The matrix is color coded to facilitate ranking of the exceedences.

Green indicates no measured value exceeded the proposed objectives, pink indicates up to 20% of the measurements exceeded the proposed objectives and red indicates that more than 20% of the measurements exceeded the appropriate proposed objectives. The sampling stations are grouped by river region, foothill or valley location and Hydrological Subarea (HSA) and within each river region, ranked high to low for temperature by MWAT64 and for DO by the October to May proposed objective of 10 mg/l.

The three river regions are the upper region, consisting of the main stem and tributaries above Squaw Rock, the middle region consisting of the watershed between Squaw Rock and Wohler Bridge, and the lower region extending from below Wohler Bridge to the ocean.

The foothill designation refers to sampling points in stream reaches that are located in the foothills with moderate slope. The valley designation refers to sampling points in stream reaches located in valley areas (main stem floodplain or terrace) that have a more gentle slope.

Placing the data in this matrix allows it to be arrayed by river region and or HSA or slope and ranked by objective exceedence values obtained from the cumulative distribution plots.

Lower River Region

The main stem river data for the lower region was obtained from the North Coast's Regional Board's Russian River Water Quality Monitoring Database. Although the database contains measurements from other stations within this river region, Odd Fellows was selected because it had the largest number of samples for the period and was the best representative of the lower region.

The tributary data was selected from datasets provided by the Sonoma County Water Agency (SCWA), and the California Department of Fish and Game (CDF&G). In all, forty individual datasets were analyzed.

The SCWA has established permanent monitoring points within the Windsor Creek and Mark West Creek watersheds and has been collecting temperature data from these stations annually since 1997.

For the purposes of this analysis, we used data for the period 1997 through 1999 from a total of thirty-two datasets from twenty-one individual stations representing Windsor Creek (2 stations),

Porter Creek (3 stations), Matanzas Creek (2 stations), Humbug Creek (2 stations), Santa Rosa Creek (2 stations) and Mark West Creek (10 stations).

The California Department of Fish and Game (CDF&G) provided eight dastasets for the period 1997 through 1999 from eight individual tributaries within the Guerneville HSA.

Temperature

Of the forty tributary datasets examined, thirty-two, or 80%, had measurements that exceeded the proposed 64°F MWAT and of those, twenty four, or 75%, had measurements that exceeded the proposed MWAT more than 20% of the time. Fifteen of the datasets, or 38%, had measurements that exceeded the proposed 75°F maximum temperature. Generally, valley stream reaches in the lower Russian River region often exceeded the proposed 64°F MWAT. Cooler temperatures are seen in stream reaches near coastal areas with marine climate influence.

Only five of the datasets, or 13%, had measurements that were below both proposed objectives.

Generally water temperatures are cooler in the upper reaches of a stream and tend to become warmer as the stream reaches the valley where the gradient becomes shallow and riparian cover tends to diminish.

The 1998 data for Mark West Creek clearly illustrate this temperature profile. The stations are numbered from downstream to upstream, station #1 is located near River Road and station #11 is located in the upper headwaters area. Note how the temperature warms from its steep, forested headwaters to its low-gradient confluence with the Laguna de Santa Rosa. The water temperatures in the upper reaches of Mark West Creek (Station 11) never exceeded either proposed objective. During the same time period, the lower reaches from Station #6 to Station #1 exceeded the proposed 64°F MWAT over 50% of the time and Station #2 exceeded the proposed 75°F maximum value 5% of the time.

<u>Table 1.</u> Mark West Creek, 1998 Water Temperature Data (SCWA). Values indicate percentage of measurements that fail to meet proposed objective under Temperature Alternative 2.

	MAY - OC	CTOBER
	MWAT 64	MAX 75
MARK WEST CREEK #2 (SCWA MAY - SEPT, 1998)	76%	5%
MARK WEST CREEK #1 (SCWA MAY - SEPT, 1998)	70%	3%
MARK WEST CREEK #3 (SCWA MAY - SEPT, 1998)	66%	3%
MARK WEST CREEK #4 (SCWA MAY - SEPT, 1998)	58%	2%
MARK WEST CREEK # 6 (SCWA MAY - SEPT, 1998)	54%	2%
MARK WEST CREEK # 7 (SCWA MAY - SEPT, 1998)	32%	
MARK WEST CREEK # 8 (SCWA MAY - SEPT, 1998)	32%	
MARK WEST CREEK #10 (SCWA MAY - SEPT, 1998)	15%	
MARK WEST CREEK #11 (SCWA MAY - SEPT, 1998)		

Daily temperature variation increases significantly from the shaded upper headwaters reaches to the valley reaches. The following box plots for Mark West Creek illustrate this very well. Figure 1 is the box plot for Station #11 in the Mark West Creek headwaters reach. Note that the

boxes are small and the adjacent value lines are short indicating the data are tightly clustered about the median or middle value. Daily temperature swings are not very large.

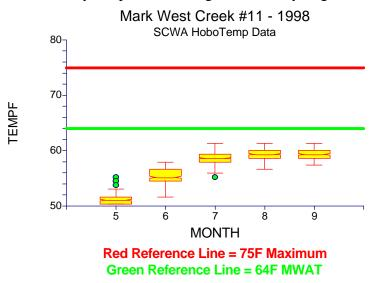


Figure 1. Mark West Creek, Station #11 – Box Plot

At Station #1 in the lower reaches of Mark West Creek, Figure 2, the water temperatures are not only higher, but exhibit considerably more variability as indicated by the height of the box and the length of the adjacent value lines.

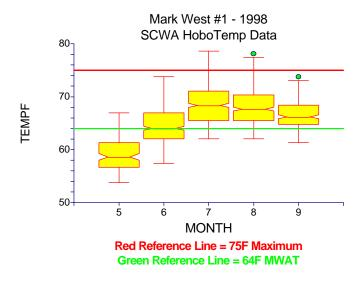


Figure 2. Mark West Creek, Station #1 – Box Plot

Dissolved Oxygen

In the lower region, dissolved oxygen measurements have been consistently collected at Odd Fellows Crossing on the Russian River main stem.

During the most sensitive life stages (egg incubation and early life stage) from October through May, 46% of the DO measurements were below the proposed 10mg/l minimum. All measurements were above the current 7.0 mg/l basin Plan minimum from June through September.

Middle River Region

The main stem river data for Healdsburg were obtained from a dataset maintained by the United States Geological Survey (USGS).

Wohler Bridge data was obtained from for the North Coast's Regional Board's Russian River Water Quality Monitoring Database. Although this database contains measurements from other stations within this river region, Wohler Bridge and Healdsburg Memorial Beach were selected because they had the largest number of samples for the period and together, were the best representatives of the lower region. The Wohler Bridge station is located just upstream of the boundary between the middle and lower regions and the Healdsburg Memorial Beach station is more centrally location within the middle region.

Comminski Station data was from a dataset provided by the Mendocino County Water Agency (MCWA).

The tributary temperature data was selected from datasets provided by the California Department of Fish and Game (CDF&G) and cover the period from 1997 through 1999. In all, twenty-six individual datasets representing twenty-four individual tributaries were analyzed for this region of the river. Four stations were classified as "Valley" and twenty as "Foothill". There was no clear relationship between this classification and the temperature regime.

Temperature

All four main stem stations had significant exceedences of the proposed 64^oF MWAT objective although the percentage of measurements exceeding the proposed objective declined going upstream from 91% at Wohler bridge to 68% at Comminski Station.

The proposed maximum temperature objective was exceeded less than 20% of the time at Wohler Bridge and Healdsburg but 26% of the time at Healdsburg Memorial Beach.

All of the twenty-six tributaries sampled in the middle region had some exceedences of the proposed 64°F MWAT and of those, nineteen or 73%, had measurements that exceeded the

proposed MWAT more than 20% of the time. Sixteen of the stream reaches, or 61%, had measurements that exceeded the proposed 75°F maximum temperature.

Over 90% of the temperature measurements in Pena Creek, lower Big Sulphur Creek and Maacama Creek exceeded the proposed 64°F MWAT and over 20% of the temperature measurements in Pena Creek and lower Big Sulfur Creek exceeded the proposed 75°F maximum temperature.

Dissolved Oxygen

In the middle region, dissolved oxygen measurements have been consistently collected at Wohler Bridge on the Russian River main stem.

During the most sensitive life stages from October through May, 32% of the DO measurements were below the proposed 10mg/l minimum. All measurements were above the current 7.0 mg/l Basin Plan minimum from June through September.

Upper River Region

The main stem temperature data were selected from datasets provided by the NCRWQCB, MCWA and USACOE. The main stem dissolved oxygen dataset was selected from the NCRWQCB database.

The tributary temperature data were selected from datasets provided by the California Department of Fish and Game (CDF&G) and the Mendocino County Water Agency (MCWA) and covers the period from 1997 through 1999. In all, eleven datasets representing ten individual tributaries were analyzed for this region of the river. Three stations were classified as "Valley" and eight as "Foothill." There was no clear relationship between this classification and the temperature regime.

Temperature

All of the eleven stream reaches sampled in the upper region had some exceedences of the proposed 64°F MWAT and of those, nine or 82%, had measurements that exceeded the proposed MWAT more than 20% of the time. Five of the stream reaches, or 45%, had measurements that exceeded the proposed 75°F maximum temperature.

Dissolved Oxygen

In the upper region, dissolved oxygen measurements have been consistently collected at East Fork of the Russian River below Coyote Dam.

During the most sensitive life stages from October through May, 74% of the DO measurements were below the proposed 10mg/l minimum. From June through September, 34% measurements were below the current 7.0 mg/l Basin Plan minimum.

Conclusion

Overall, attainment of the proposed temperature and dissolved oxygen objectives varied by location. In the case of temperature, the proposed objective for the summer months is commonly exceeded. Dissolved oxygen in the mainstem often exceeds the proposed objective for sensitive life stages. In some cases, this may be a function of water temperature, i.e., less oxygen can be dissolved as temperature increases.

For water temperature, our current datasets cover only a small portion of the main stem and tributary areas. Dissolved oxygen data is even more sparse, with sufficient data at only a few mainstem stations.

To a major extent, this is a function of the cost and ease of obtaining the data. With the advent of small, inexpensive continuous temperature monitoring devices, or dataloggers, obtaining high-quality temperature data is relatively easy. The devices are small enough to be easily hidden and can be placed nearly anywhere. They are quite reliable and require no maintenance once deployed. With their low cost, less than \$200 each, and small size, financial exposure due to loss or vandalism is minimal.

Although continuous monitoring devices exist for the measurement of dissolved oxygen, they are relatively large and very expensive. The cost for a multi-parameter datalogger that measures dissolved oxygen, temperature, pH, specific conductivity and water depth is approximately \$5,000. They are many times the size of temperature loggers, and in addition, require periodic sensor maintenance after deployment in the field. Their large size makes them difficult to hide and risk of loss due to vandalism becomes significant.

In addition to the issues relative to the monitoring hardware, there are data quality issues with the existing datasets. Sampling frequencies may vary, measurement times are rarely the same and different calibration and deployment protocols may be used.

Recognizing these limitations, and the need for a more coordinated basin-wide monitoring effort, some of the agencies involved in data collection within Russian River watershed have formed a coalition, informally known as the Russian River Interagency Temperature Monitoring Workgroup. To date, the members of the workgroup include the Sonoma County Water Agency (SCWA), the Mendocino County Water Agency (MCWA), the California Department of Fish and Game (CDFG), the City of Santa Rosa and the North Coast Regional Water Quality Control Board (NCRWQCB). It is envisioned that the workgroup membership will expand to include all agencies and Tribes working within the watershed.

The purpose of the workgroup is to establish uniform measurement, calibration and deployment protocols for the collection of temperature data throughout the watershed. In addition, the agencies involved have agreed to pool their resources and share both expertise and equipment as well as the data generated through their cooperative efforts.

It is hoped that this group will form the nucleus of an even larger effort dedicated to the establishment of coordinated regional monitoring throughout the Russian River basin.

In an effort to fill the data gaps that exist in our knowledge of the Russian River system, additional monitoring efforts in the summer of 2000 will be directed towards the following:

- Assessment of additional tributaries
- Assessment of additional reaches of previously assessed tributaries
- Establishment of baseline monitoring points in selected tributaries
- Pool stratification studies
- Main stem and tributaryDO monitoring
- Collection of mainstem diel data (temperature, DO, pH, and specific conductivity) and nutrients for Russian River model calibration
- Diel study on the West Fork of the Russian River as a cooperative effort involving the Coyote Valley Tribe, the NCRWQCB, and the MCWA.

References Cited:

Griffin, L.M., D. Livingstone, and L. M. Griffin, Jr. 1998. Saving the Marin-Sonoma Coast. Sweetwater Springs Press.

State Water Resources Control Board. 1997. Staff Report – Russian River Watershed. Division of Water Rights.

Table 2. Temperature objectives attainment analysis

				cate Percentage Of Measurements That Failed To				
River Region	Foothill(F) Valley (V)	Year	Calwater Hydrologic	Main Stem Station (Data Source, Date)	Temperature Al		ature Alt	2
			Subarea				1	
					NOV -		MAY	
					MWAT			MAX 75
т .			CHEDNEVILLE	ODD FELLOWS (DWOCD 1000 1000)	56	75	64	
L				ODD FELLOWS (RWQCB 1988 - 1999)	28%		94%	8%
M				WHOLER BRIDGE (RWQCB 1988 - 1999)	34%		91%	1%
M				HEALDSBURG MEMORIAL BEACH (RWQCB 1988 - 1999)	44%		86%	26%
M			RUSSIAN RIVER	RUSSIAN RIVER HEALDSBURG (USGS 1998-2000)	25%		82%	14%
M			GEYSERVILLE	COMMINSKI STATION (MCWA JUNE - SEPT, 1999)	N/A	N/A	68%	
U			EAST FORK RR	EAST FORK RR [COYOTE DAM] (USACOE - 1998)	11%		33%	
U			EAST FORK RR	EAST FORK RR (RWCB 1988 - 1999)			22%	2%
U			EAST FORK RR	EAST FORK RR (MCWA JUNE - SEPT, 1999)	N/A	N/A	21%	
				TRIBUTARY DATA				
L	V	97	MARK WEST CREEK	MARK WEST CREEK #1 (SCWA MAY - SEPT, 1997)	N/A	N/A	96%	
L	V	98	MARK WEST CREEK	SANTA ROSA CREEK #1 (SCWA JUN - OCT, 1998)	N/A	N/A	88%	20%
L	V	98	WINDSOR CREEK	WINDSOR CREEK #2 (SCWA MAY - SEPT, 1998)	N/A	N/A	87%	5%
L	V	97	MARK WEST CREEK	PORTER CREEK #1 (SCWA MAY - SEPT, 1997)	N/A	N/A	82%	8%
L	V	98	WINDSOR CREEK	WINDSOR CREEK #1 (SCWA MAY - SEPT, 1998)	N/A	N/A	78%	15%
L	V	98	MARK WEST CREEK	MARK WEST CREEK #2 (SCWA MAY - SEPT, 1998)	N/A	N/A	76%	5%
L	V	98	MARK WEST CREEK	MARK WEST CREEK #1 (SCWA MAY - SEPT, 1998)	N/A	N/A	70%	3%
L	V	98	MARK WEST CREEK	SANTA ROSA CREEK #2 (SCWA JUN - OCT, 1998)	N/A	N/A	68%	2%
L	V	98	MARK WEST CREEK	MARK WEST CREEK #3 (SCWA MAY - SEPT, 1998)	N/A	N/A	66%	3%
L	V	97	MARK WEST CREEK	MARK WEST CREEK #5 (SCWA MAY - SEPT, 1997)	N/A	N/A	63%	2%
L	V	97	MARK WEST CREEK	MARK WEST CREEK #4 (SCWA MAY - SEPT, 1997)	N/A	N/A	63%	
L	F	98	MARK WEST CREEK	PORTER CREEK #3 (SCWA MAY - SEPT, 1998)	N/A	N/A	59%	9%
L	F	97	GUERNEVILLE	EAST AUSTIN CREEK (DFG JULY - SEPT, 1997)	N/A	N/A	58%	
L	V	98	MARK WEST CREEK	MARK WEST CREEK #4 (SCWA MAY - SEPT, 1998)	N/A	N/A	58%	2%
L	V	98	MARK WEST CREEK	PORTER CREEK #1 (SCWA MAY - SEPT, 1998)	N/A	N/A	57%	1%
L	V	98	MARK WEST CREEK	MARK WEST CREEK # 6 (SCWA MAY - SEPT, 1998)	N/A	N/A	54%	2%

Table 2. Temperature objectives attainment analysis

	1 77	1 07	LA DIA HIEGE	ALADY WEST ODERY #6 (GOVIA MAY)	37/4	D7/A	4007	
L	V	97	MARK WEST CREEK	MARK WEST CREEK #6 (SCWA MAY - SEPT, 1997)	N/A	N/A	42%	
L	V	98	MARK WEST CREEK	MATANZAS CREEK #2 (SCWA MAY - SEPT, 1998)	N/A	N/A	42%	1%
L	F	98	MARK WEST CREEK	PORTER CREEK #2 (SCWA MAY - SEPT, 1998)	N/A	N/A	42%	
L	V	97	MARK WEST CREEK	MARK WEST CREEK #8 (SCWA MAY - SEPT, 1997)	N/A	N/A	39%	
L	V	98	MARK WEST CREEK	MATANZAS CREEK #1 (SCWA MAY - SEPT, 1998)	N/A	N/A	35%	1%
L	V	97	MARK WEST CREEK	MATANZAS CREEK #1 (SCWA MAY - SEPT, 1997)	N/A	N/A	33%	
L	V	98	MARK WEST CREEK	MARK WEST CREEK #7 (SCWA MAY - SEPT, 1998)	N/A	N/A	32%	
L	V	98	MARK WEST CREEK	MARK WEST CREEK # 8 (SCWA MAY - SEPT, 1998)	N/A	N/A	32%	
L	V	97	MARK WEST CREEK	MATANZAS CREEK #2 (SCWA MAY - SEPT, 1997)	N/A	N/A	27%	
L	F	97	MARK WEST CREEK	PORTER CREEK #2 (SCWA MAY - SEPT, 1997)	N/A	N/A	17%	
L	F	97	MARK WEST CREEK	MARK WEST CREEK #9 (SCWA MAY - SEPT, 1997)	N/A	N/A	17%	
L	F	98	MARK WEST CREEK	MARK WEST CREEK #10 (SCWA MAY - SEPT, 1998)	N/A	N/A	15%	
L	V	97	MARK WEST CREEK	MARK WEST CREEK #7 (SCWA MAY - SEPT, 1997)	N/A	N/A	13%	
L	F	98	MARK WEST CREEK	HUMBUG CREEK #2 (SCWA MAY - SEPT, 1998)	N/A	N/A	12%	
L	F	98	GUERNEVILLE	LOWER POCKET CANYON CREEK (DFG JLU - OCT, 1998)	N/A	N/A	12%	
L	F	98	MARK WEST CREEK	HUMBUG CREEK #1 (SCWA MAY - SEPT, 1998)	N/A	N/A	11%	
L	F	97	GUERNEVILLE	MISSION CREEK (DFG JULY - OCT, 1997)	N/A	N/A	8%	2%
L	F	97	MARK WEST CREEK	HUMBUG CREEK #1 (SCWA MAY - SEPT, 1997)	N/A	N/A	6%	
L	F	97	GUERNEVILLE	UPPER DUTCH BILL CREEK (DFG JULY - SEPT, 1997)	N/A	N/A	1%	
L	F	97	GUERNEVILLE	FIFE CREEK (DFG JULY - SEPT, 1997)	N/A	N/A		
L	F	99	GUERNEVILLE	HOBSON CREEK (DFG JUNE - SEPT, 1999)	N/A	N/A		
L	F	99	GUERNEVILLE	MT. JACKSON CREEK (DFG JULY - SEPT, 1999)	N/A	N/A		
L	F	98	MARK WEST CREEK	MARK WEST CREEK #11 (SCWA MAY - SEPT, 1998)	N/A	N/A		
L	F	98	GUERNEVILLE	UPPER POCKET CANYON CREEK (DFG JUL - OCT, 1998)	N/A	N/A		
M	F	98	WARM SPRINGS	UPPER PENA CREEK (DFG JULY - SEPT, 1998)	N/A	N/A	100%	24%
M	F	99	SULPHUR CREEK	L. BIG SULPHUR CREEK (DFG JUNE - SEPT, 1999)	N/A	N/A	99%	23%
M	V	98	GEYSERVILLE	MAACAMA CREEK (DFG JULY - SEPT, 1998)	N/A	N/A	98%	4%
M		98	WARM SPRINGS	LOWER PENA CREEK (DFG JULY - SEPT, 1998)	N/A	N/A	91%	10%
M	F	99	SULPHUR	MIDDLE BIG SULPHUR CREEK (DFG	N/A	N/A	85%	19%

Table 2. Temperature objectives attainment analysis

			CREEK	JUNE - SEPT, 1999)				
M	F	98	DRY CREEK	REDWOOD LOG CREEK (DFG JULY - SEPT, 1998)	N/A	N/A	72%	3%
M	F	99	SULPHUR CREEK	LOWER LITTLE SULPHUR CREEK (DFG JUL - SEP, 1999)	N/A	N/A	72%	1%
M	F	98	WARM SPRINGS	FALL CREEK (DFG JULY - SEPT, 1998)	N/A	N/A	64%	4%
M	F	98	GEYSERVILLE	CROCKER CREEK (DFG JULY - SEPT, 1998)	N/A	N/A	62%	
M	F	98	GEYSERVILLE	KELLOG CREEK (DFG JULY - SEPT, 1998)	N/A	N/A	56%	
M	F	97	GEYSERVILLE	FOOTE CREEK (DFG JULY - SEPT, 1997)	N/A	N/A	54%	
M		99	WARM SPRINGS	WOODS CREEK (DFG JULY - SEPT, 1999)	N/A	N/A	53%	
M	F	99	SULPHER CREEK	FRAISER CREEK (DFG JULY - SEPT, 1999)	N/A	N/A	52%	3%
M	F	99	SULPHUR CREEK	NORTH BRANCH LIT. SULPHUR CREEK (DFG JUL-SEP,99)	N/A	N/A	52%	2%
M	F	99	SULPHUR CREEK	SQUAW CREEK (DFG JULY - SEPT, 1999)	N/A	N/A	52%	1%
M	F	98	GEYSERVILLE	GILL CREEK (DFG JULY - SEPT, 1998)	N/A	N/A	51%	2%
M	F	98	WARM SPRINGS	DUTCHER CREEK (DFG JULY - SEPT, 1998)	N/A	N/A	46%	2%
M	V	98	WARM SPRINGS	KELLY CREEK (DFG JULY - SEPT, 1998)	N/A	N/A	42%	11%
M	F	99	SULPHUR CREEK	ALDER CREEK CREEK (DFG JUNE - SEPT, 1999)	N/A	N/A	38%	
M	F	97	GEYSERVILLE	LOWER FRANZ CREEK (DFG JULY - SEPT, 1997	N/A	N/A	15%	3%
M	V	98	WARM SPRINGS	GRAPE CREEK (DFG JULY - SEPT, 1998)	N/A	N/A	12%	
M	F	98	WARM SPRINGS	WINE CREEK (DFG JULY - OCT, 1998)	N/A	N/A	8%	
M	V	97	GEYSERVILLE	UPPER FRANZ CREEK (DFG JULY - SEPT, 1997)	N/A	N/A	5%	3%
M	F	99	WARM SPRINGS	CRANE CREEK (DFG JUNE - SEPT, 1999)	N/A	N/A	3%	
M	F	99	SULPHUR CREEK	UPPER LITTLE SULPHUR CREEK (DFG JUNE - SEPT, 1999)	N/A	N/A	2%	
M	F	99	SULPHUR CREEK	WILDHORSE CREEK (DFG JULY- SEPT, 1999)	N/A	N/A	2%	
U	V	97	UKIAH	MCNAB CREEK (DFG JULY - SEPT, 1997)	N/A	N/A	93%	
U	V	97	UKIAH	WEST FORK RUSSIAN RIVER (DFG JULY - SEPT, 1997)	N/A	N/A	93%	19%
U	F	98	UKIAH	HOWELL CREEK (DFG JULY - SEPT, 1998)	N/A	N/A	88%	4%
U	F	99	FORSYTHE CREEK	MILL CREEK (DFG JUNE - SEPT, 1999)	N/A	N/A	79%	5%
U	F	99	FORSYTHE CREEK	FORSYTHE CREEK (MCWA JUNE - SEPT, 1999)	N/A	N/A	78%	10%
U	F	99	FORSYTHE CREEK	FORSYTHE CREEK (DFG JUNE - SEPT, 1999)	N/A	N/A	72%	12%
U	F	99	UKIAH	ACKERMAN CREEK (MCWA JUNE - SEPT, 1999)	N/A	N/A	52%	
U	F	99	FORSYTHE CREEK	ELDRIDGE CREEK (DFG JUNE - SEPT, 1999)	N/A	N/A	43%	

Table 2. Temperature objectives attainment analysis

U	F	98	UKIAH	MCDOWELL CREEK (DFG JULY - OCT,	N/A	N/A	40%	
				1998)				
U	F	99	UKIAH	ORRS CREEK (MCWA JUNE - SEPT, 1999)	N/A	N/A	18%	
U	V	99	UKIAH	UPPER GIBSON CR. (MCWA JUNE - SEPT,	N/A	N/A	2%	
				1999)				

Table 3	3. Dissolved oxyge	en objective attainment analysis.		
		Values Indicate Percentage Of Measurements That Failed To Meet Appropriate Objective		
River	Calwater Hydrologic	Station (Data Source, Date)	Dissolve	d Oxygen
Region	Subarea			
			OCT - MAY	JUNE - SEPT
			MIN 10 MG/L	MIN 7.0 MG/L
L	GUERNEVILLE	ODD FELLOWS (RWQCB 1988 - 1999)	46%	
M	GUERNEVILLE	WHOLER BRIDGE (RWQCB 1988 - 1999)	32%	
M	GUERNEVILLE	HEALDSBURG MEMORIAL BEACH (RWQCB 1988 - 1999)	41%	8%
U	EAST FORK RR	EAST FORK RR (RWCB 1988 - 1999)	74%	34%